ENROLLED ORDINANCE 178-54

LAYING OUT, RELOCATION AND IMPROVEMENT OF COUNTY TRUNK HIGHWAY O, CTH ES to CTH D PROJECT I.D. 2722-08-71

WHEREAS, the County Board of Supervisors of Waukesha County finds that the proper improvement in maintenance of County Trunk Highway O in the City of New Berlin from a point that is 1320.46 feet North 01 degrees 00 minutes 35 seconds East of the Southeast ¼ corner of Section 15, Town 6 North, Range 20 East, in the City of New Berlin, Waukesha County, State of Wisconsin to a point that is 666.18 feet South 02 degrees 28 minutes 05 seconds West of the East ¼ corner of Section 10, Town 6 North, Range 20 East, in the City of New Berlin, Waukesha County, State of Wisconsin, requires certain relocation or changes and the acquisition of certain rights of way as shown on the plat marked "PLAT OF RIGHT OF WAY REQUIRED FOR C.T.H. O CTH ES to CTH D PROJECT I.D. 2722-08-71"

THE COUNTY BOARD OF SUPERVISORS OF THE COUNTY OF WAUKESHA DOES ORDAIN that the plat marked "PLAT OF RIGHT OF WAY REQUIRED FOR C.T.H. O, CTH ES to CTH D. PROJECT I.D. 2722-08-71 on file in the County Clerk's office is adopted by reference under the authority granted by Section 83.08 and Chapter 32 of the Wisconsin Statutes.

IT IS FURTHER ORDAINED that County Trunk Highway O in the City of New Berlin is hereby changed or relocated from a point that is 1320.46 feet North 01 degrees 00 minutes 35 seconds East of the Southeast ¹/₄ corner of Section 15, Town 6 North, Range 20 East, in the City of New Berlin, Waukesha County, State of Wisconsin to a point that is 666.18 feet South 02 degrees 28 minutes 05 seconds West of the East ¹/₄ corner of Section 10, Town 6 North, Range 20 East, in the City of New Berlin , Waukesha County, State of Wisconsin, in accordance with the plat marked "PLAT OF RIGHT OF WAY REQUIRED FOR C.T.H. O, CTH ES to CTH D. PROJECT I.D. 2722-08-71.

IT IS FURTHER ORDAINED that the County shall acquire those rights of way and other interests as shown on the plat marked "PLAT OF RIGHT OF WAY REQUIRED FOR C.T.H. O, CTH ES to CTH D. PROJECT I.D. 2722-08-71.

LAYING OUT, RELOCATION AND IMPROVEMENT OF COUNTY TRUNK HIGHWAY O, CTH ES TO CTH D PROJECT I.D. 2722-08-71

Presented by: Public Works Committee Keith Hammitt, Chair James Batzko vI J. Er Dari el R. Gaughan Christine M. Howard Darlene M. Johnson **Richard Morris**

The foregoing legislation adopted by the County Board of Supervisors of Waukesha County, Wisconsin, was presented to the County Executive on:

Date:

Margaret Wartman, County Clerk

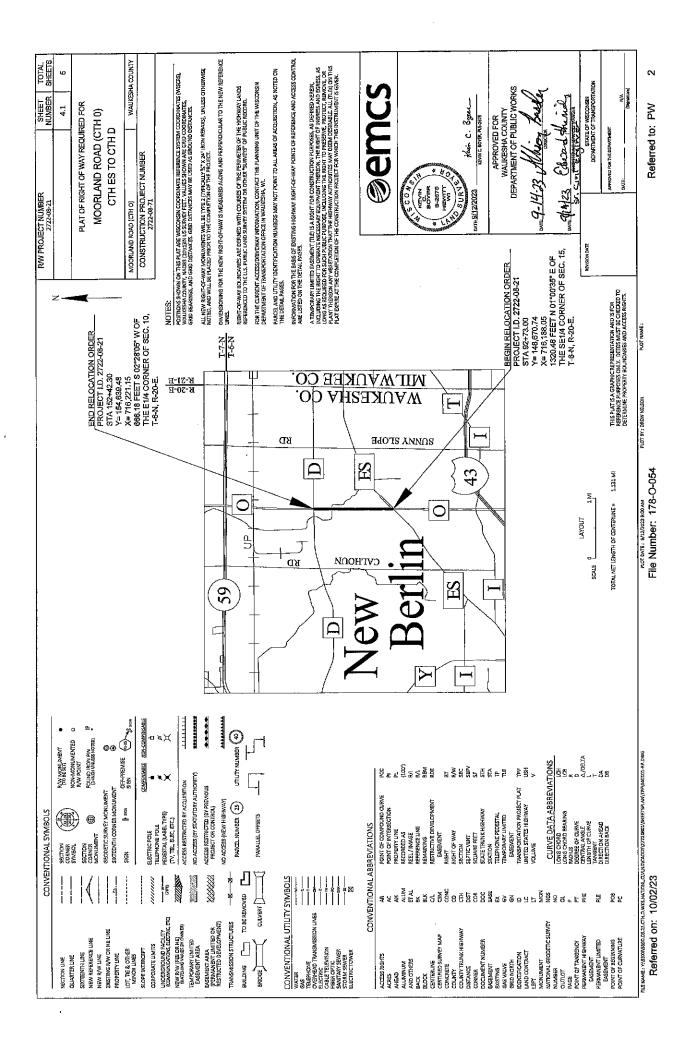
The foregoing legislation adopted by the County Board of Supervisors of Waukesha County, Wisconsin, is hereby:

Approved: X Vetoed:

Date: 10

Paul Farrow, County Executive

178-0-054



Reference Date Date Seale ferred 4.2 4.2 memorie 0 0 0 0 0 0 medrink 0 0 0 0 0 0 medri								
Image: Market ma 10/02/23	1	DATE	SCALE, FEET	HWY: MOORLAND ROAD (CTH O)		2722-08-21	PLAT SHEET	4.2
Rationate: 922/2023 1238-M Pacifie: Deevine and Rationate: Rationate: Rationate: 178-0-054 File Number: 178-0-054 Referred to: PW		GRID FACTOR 1.0000000			CONSTRUCTION PROJECT NUMBER	2722-08-71	PS&E SHEET	ш
	FILE NAME: D40101-4P.DWG LAYOUT NOME -4.2		D.M.		DREW NELSON PLOT NAME :	PLOT SCALE:		WISODI/CADDS SHEET 75
	Referred on: 10/02/23		File	Number: 178-0-054			Referred to: PV	د ۲

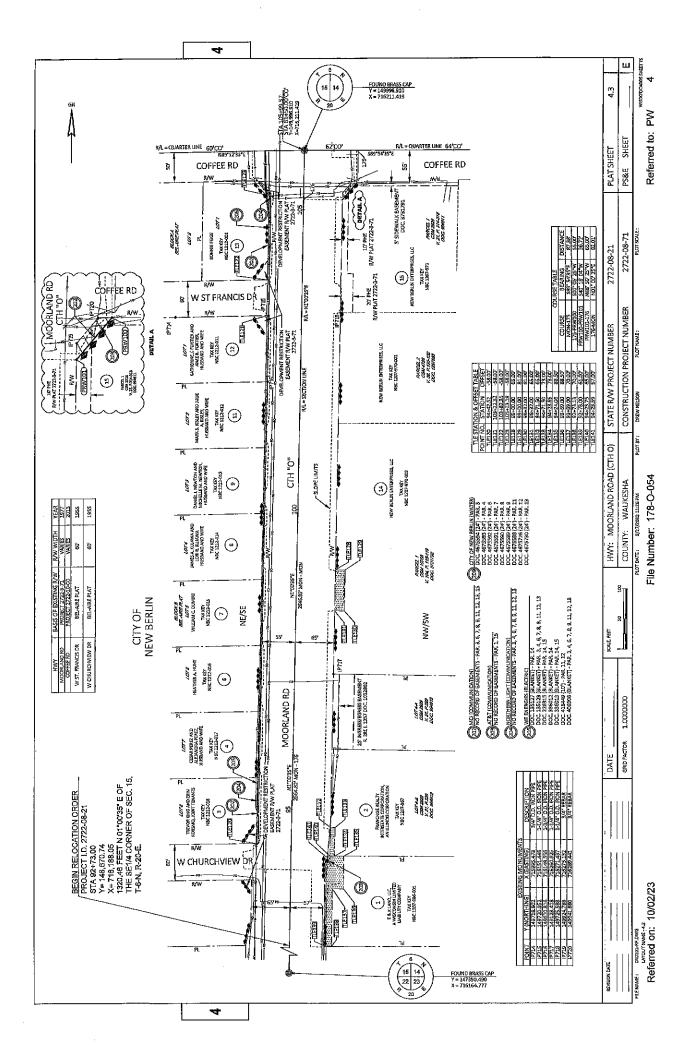
÷

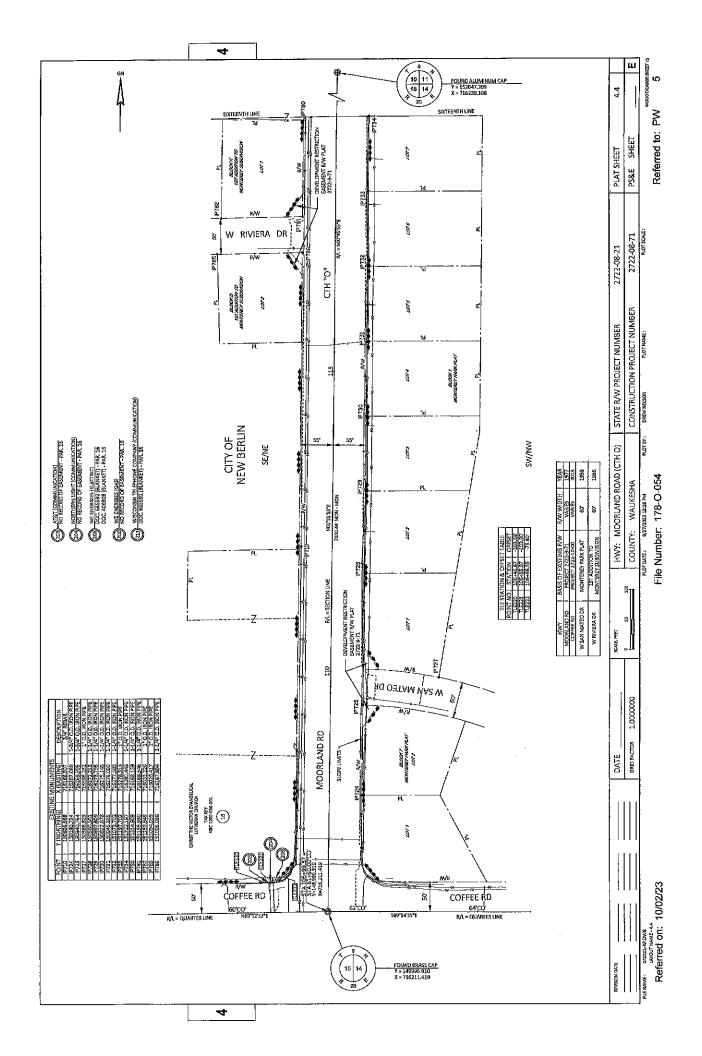
				R/N	R/W SF REQUIRED	IRED	L L L
			NEW	EXISTING	TOTAL	TOTAL REMAINING	1LE S.F.
		TLE					2974
_	FRANCHISE REALTY INTERSTATE CORPORATION, AN ILLINOIS CORPORATION	TLE	1	1	ł	1	382
_	TREVOR KING AND ERIN KORSMO, JOINT TENANTS	TLE		1	I	1	330
	CESAR PEREZ AND ALEJANDRA PEREZ, HUSBAND AND WIFE	TLE	1	1	1		330
	HEATHER A. HUNT	μE	1				330
	WILLIAM C. DUMIRE	TLE	1		1		330
	JAMES A. KUJAWA AND LORI R. KUJAWA, HUSBAND AND WIFE	TLE	1	1	1	ł	330
	DANIEL J. NEWTON AND MICHELLE M. NEWTON, HUSBAND AND WIFE	TLE	!	ł	ł	ł	330
	MARK S. KISLEY AND JULIE A. KISLEY, HUSBAND AND WIFE	TLE	1	1	1	:	99 99
	KATHERINE J. FORTIER AND AIME R. FORTIER, HUSBAND AND WIFE	TLE					331
	BONNE FEIGE	TLE	1	ł	ł		417
	NEW BERLIN ENTERPRISES, LLC, A WISCONSIN LIMITED LIABILITY COMPANY	LTE	ł	1	I		1088
	17		207		207	42342	
	CHRIST THE VICTOR EVANGELICAL LUTHERAN CHURCH	I TLE					218
	NEZIR HALILOVIC AND RADOSLAVKA HALILOVIC, HUSBAND AND WIFE	TLE	1	1	1	-	131
	CLARA S. STRIZIC	TLE	1	1	I	1	80
	CITY OF NEW BERLIN	TLE	1	1	1	1	542
	THE ROBERT P. AND PHYLLIS M. PETERSON JOINT REVOCABLE TRUST	FEE/TLE	315	1	315	657964	800
-							
	MCI (COMMUNICATION)	RELEASE OF RIGHTS					
	AT&T (COMMUNICATION)	RELEASE OF RIGHTS					
	NORTHERN LIGHT (COMMUNICATION)	RELEASE OF RIGHTS					
4.3 4.4, 4.5 & 4.6	WE ENERGIES (ELECTRIC)	RELEASE OF RIGHTS					
1	CITY OF NEW BERLIN (WATER)	RELEASE OF RIGHTS					
1	WE ENERGIES (GAS)	RELEASE OF RIGHTS					
1	WISCONSIN TELEPHONE COMPANY (COMMUNICATION)	RELEASE OF RIGHTS					
1.7	SPECTRUM (COMMUNICATION)	RELEASE OF RIGHTS					
1	CITY OF NEW BERLIN (SANITARY SEWER)	RELEASE OF RIGHTS					
£1	CITY OF NEW BERLIN (DRAINAGE FASEMENT)						

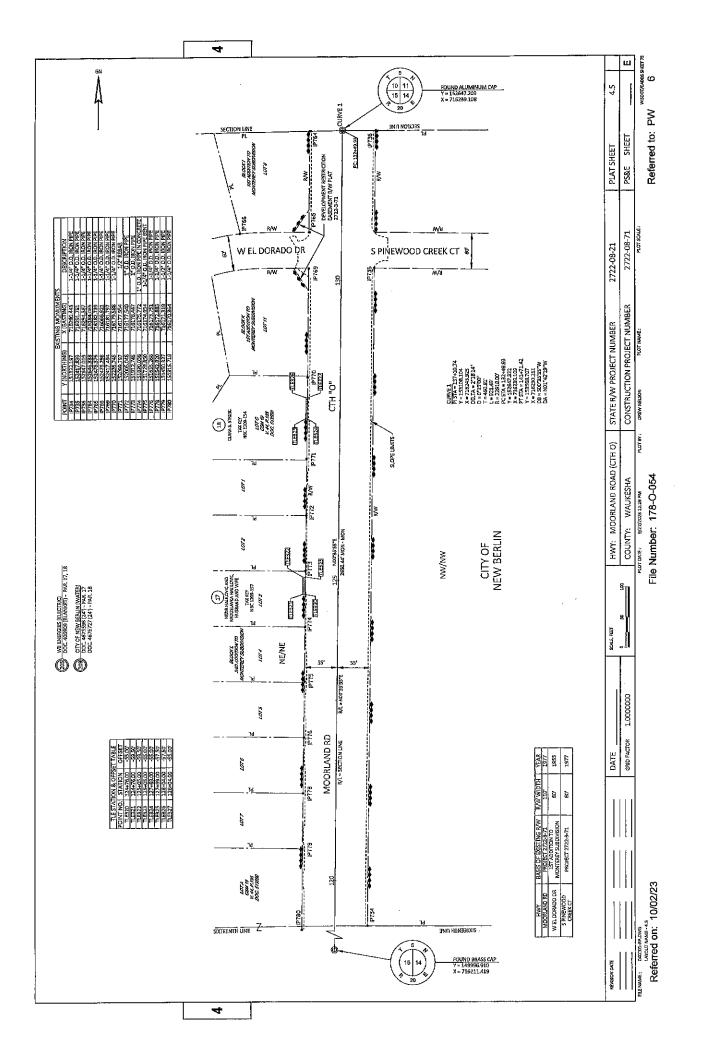
SCHEDULE OF LANDS & INTERESTS REQUIRED

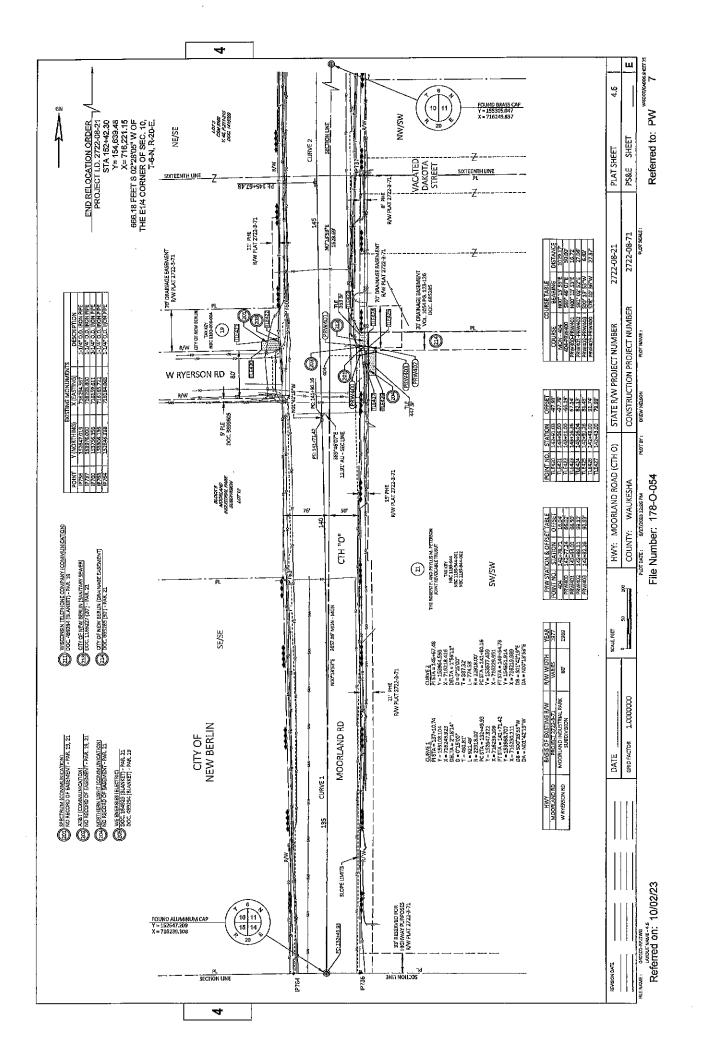
4

4










VOTE RESULTS



Ordinance 178-0-054

Ordinance 178-O-054: Laying Out, Relocation and Improvement of County Trunk Highway O,CTH ES to CTH (Passed By Majority Vote

		AYE	D18 - Nelson	AYE	D9 - Heinrich
		AYE	D17 - Meier	AYE	D8 - Koremenos
AYE	D25 - Johnson	AYE	D16 - Crowley	AYE	D7 - LaFontain
AYE	D24 - Bangs	AYE	D15 - Kolb	AYE	D6 - Walz
AYE	D23 - Hammitt	AYE	D14 - Mommaerts	AYE	D5 - Grant
AYE	D22 - Szpara	AYE	D13 - Decker	AYE	D4 - Batzko
AYE	D21 - Gaughan	AYE	D12 - Wolff	AYE	D3 - Morris
AYE	D20 - Schellinger	AYE	D11 - Howard	AYE	D2 - Weil
AYE	D19 - Enriquez	AYE	D10 - Thieme	AYE	D1 - Foti

7th Meeting, 178th Year of the County Board of Supervisors - October 24 2023 07:11:5 Meeting

October 24, 2023