ENROLLED ORDINANCE 178-10

AMEND THE TEXT OF THE TOWN OF DELAFIELD ZONING CODE BY CREATING SECTION 17.04 5. R. PLANNED DEVELOPMENT DISTRICT NO. 1 RZ114

WHEREAS, after proper notice was given, a public hearing was held and the subject matter of this Ordinance was approved by the Delafield Town Board on October 11, 2022; and

WHEREAS, the matter was referred to and considered by the Waukesha County Park and Planning Commission, which recommended approval and reported that recommendation to the Land Use, Parks and Environment Committee and the Waukesha County Board of Supervisors, as required by Section 60.62, Wis. Stats.

THE COUNTY BOARD OF SUPERVISORS OF THE COUNTY OF WAUKESHA ORDAINS that the text of the Town of Delafield Zoning Code, adopted by the Town of Delafield on July 20, 1998, is hereby amended to create Section 17.04 5. R., Planned Development District No. 1, more specifically described in the "Staff Report and Recommendation" on file in the office of the Waukesha County Department of Parks and Land Use and made a part of this Ordinance by reference RZ114, is hereby approved.

BE IT FURTHER ORDAINED that the Waukesha County Clerk shall file a certified copy of this Ordinance with the Town Clerk of Delafield.

BE IT FURTHER ORDAINED that this Ordinance shall be in full force and effect upon passage, approval and publication.

File Number: 178-O-001

AMEND THE TEXT OF THE TOWN OF DELAFIELD ZONING CODE BY CREATING SECTION 17.04 5. R. PLANNED DEVELOPMENT DISTRICT NO. 1 RZ114

Approved by:	Presented by:
Executive Committee	Land Use, Parks & Environment Committee
Que Juhan	307
Paul L. Decker, Chair	Tyler J. Foti, Chair
Tyler J./Foti	Jennifer Grant (NO)
Keith Hammitt	Christine M. Howard
James A. Heinrich	Robert L. Kolb
Jacob LaFontain	Brian Meier
Larry Nelson	Chris Mommaerts
Peter M. Wolff	Gary J. Szpora
was presented to the County Executive Date: $\frac{5/30/2023}{}$	
The foregoing legislation adopted by the hereby: Approved: Vetoed:	the County Board of Supervisors of Waukesha County, Wisconsin, is
Date: <u>le/2/2023</u>	ul Farrow, County Executive
Pd	arranow, County executive

COMMISSION ACTION

The Waukesha County Park and Planning Commission after giving consideration to the subject matter of the <u>Ordinance</u> to amend the Town of Delafield Zoning Code hereby recommends <u>approval</u> of RZ114 (Text Amendment/Town of Delafield Board) in accordance with the attached "Staff Report and Recommendation".

PARK AND PLANNING COMMISSION

March 16, 2023

Hherry

Robert Peregrine

James Siepmann, Chairperson

Richard Morris

William Groskopf

William Mitchell

Referred on: 03/21/23 File Number: 178-O-001

Referred to: LU

2

WAUKESHA COUNTY DEPARTMENT OF PARKS AND LAND USE STAFF REPORT AND RECOMMENDATION TEXT AMENDMENT

FILE NO.:

RZ114

DATE:

March 16, 2023

PETITIONER:

Town of Delafield Board W302 N1254 Maple Ave.

Delafield, WI 53018

REQUEST:

Amend the Town of Delafield Zoning Code (Town Ordinance No. 2022-04) by creating Section 17.04 5. R. "Planned Development District No. 1".

PUBLIC HEARING DATE:

October 4, 2022.

PUBLIC REACTION:

Eleven people spoke. Concerns were expressed about smaller lot sizes, narrow lot widths, 20' offsets and increased density and one person expressed disinterest in condominiums in Zones 3 and 4. Traffic concerns were raised. Some expressed concern about the property eligible for the proposed district potentially having double or triple the density of nearby developments. A couple of people expressed a preference for 20,000 square foot lots. One speaker noted that open space in the ordinance is 60-70% while most of the town is 85%. A comment was made that the ordinance does not reflect the town's motto. Comments were made about sewer systems being near capacity with heavy rains. One person expressed concern about the prospect of 250 dwelling units when sewer and water capacity is unknown. Another comment was offered about the look of dumpster corrals. A couple of people expressed that it is not the town's job to make the development work for the developer. Others felt that the development would be cookie cutter like Lake Country Village. A couple of people expressed that this ordinance is progress towards being more compatible but that there is still more work needed.

A property owner representative stated that this ordinance acts as an overlay and that other uses, including commercial or larger lots, can still be considered. He explained that if a developer wanted to do this type of project, it takes a little more density and the trade-off to light industrial use was multi-family but that was taken off the table and later senior use was also taken off the table.

TOWN PLAN COMMISSION ACTION:

The Town of Delafield Plan Commission, at their meeting of October 4, 2022, unanimously recommended approval of the request.

TOWN BOARD ACTION:

The Town Board of Delafield, at their meeting of October 11, 2022, by a vote of 4 to 1, recommended approval of the request per Town Ordinance 2022-04.

COMPLIANCE WITH THE COUNTY LAND DEVELOPMENT PLAN:

The subject ordinance creates a new specialized zoning district but does not effectuate a zoning change for any property. The ordinance is consistent with the housing and natural resource protection recommendations of the county plan in that it provides for a variety of housing types in an area served by municipal sewer and the code language requires the preservation of the environmental corridor on site.

OTHER CONSIDERATIONS:

The Town of Delafield is proposing to create a new specialized zoning district, Planned Development District No. 1. The new zoning category would only be available to the Thomas farm property, which is comprised of 152 acres to the north of Golf Rd. and I-94 between Glen Cove Rd. and Elmhurst Rd. The request to create the district only makes the district available in the zoning code. A separate action to rezone the Thomas farm to this district would be required. The district limits uses to single family lots and residential condominiums. The district sets forth lot size, building height, open space, buffering and natural resource protection standards. Referred on: 03/21/23 File Number: 178-O-001 Referred to: LU 3

Prior to any land being rezoned to this category, various "general development plan" requirements must be satisfied. For instance, a traffic study must be completed, water supply planning must be done to ensure that natural resources and nearby wells will not be negatively impacted, sewer planning must be completed, stormwater management planning and a natural resource protection plan must be completed to ensure protection of all environmental corridors and wetlands.

This district was first drafted to accommodate mixed use development on the south part of the Thomas farm. However, there was stiff neighborhood opposition to senior housing, office and multi-family use types. Accordingly, the town significantly revised the draft ordinance to remove those use types from consideration. The proposed district would allow for minimum 20,000 square foot lots in proposed Zone 1, 15,000 square foot lots in Zone 2 and minimum 10,000 square foot lots in zones 3 and 4.

The first draft for this district had been prepared based upon the recommendations of a workgroup that was convened by the town and county six times in 2020 to study the best uses for the land. The workgroup consisted of four neighborhood property owners, three local development professionals, property owner representatives and town and county staff. The workgroup met six times and produced recommendations that provided for mixed uses on the site, with the north part of the site being planned for residential use and the south part being available for a mix of senior housing, multi-family residential, office and single family residential uses. Many workgroup members felt that these uses were suitable in the south part of the site that is affected by the noise and aesthetics of the adjacent I-94. Some workgroup members felt that single family lots near I-94 were undesirable. The developers that were part of the workgroup noted that they felt that high bedrock conditions made parts of the site more difficult and costly to develop. They expressed that smaller lot sizes might be more feasible, particularly on the south part of the site. Some workgroup members questioned smaller lots.

Some of the recommendations of the workgroup have been included in this proposed ordinance. For instance, the district requires the preservation of the environmental corridor on the site that is comprised of upland woods to the north and areas of wetlands. 100' landscape buffers are required along Glen Cove Rd. and Golf Rd. A 50' landscape buffer is required along Elmhurst Rd. Other treelines are designated for preservation to maintain existing visual barriers on the site. The district also requires a recreational path network that will provide a trail connection from the vicinity of the High Point Estates subdivision to the west northeasterly to the Lake Country Trail near Elmhurst Rd. In addition, the workgroup supported the requirement of special studies regarding traffic, water and sewer infrastructure and the preservation of extensive open space and a development wide trail network. All of these requirements have been included within this ordinance.

The ordinance provides for a maximum of 230 dwelling units on the 152 acre property, which equates to 1.5 dwelling units per acre. This is slightly less than the 248 dwelling units that would be achieved if the site were developed at the Low Density Residential and Environmental Corridor thresholds. The adjacent subdivisions to the east and west are planned in the Low Density Residential category. There are 111.2 acres outside of the environmental corridor. There are 30.7 upland environmental corridor acres for a total of 141.9 upland acres on the site. The maximum allowable density would be roughly twice that of the actual density of the immediately abutting subdivisions, one of which contains large areas of wetland. However, there are also denser condominium and multi-family developments within the large neighborhood that have considerably higher densities with the highest density project being High Ridge Condos at nearly three dwelling units per acre.

The town has received a concept plan (see Exhibit A) from a developer seeking to purchase the property. The developer is currently working to conduct the supplemental studies required by this ordinance but has not yet submitted an application to rezone the property.

STAFF RECOMMENDATION:

It is the opinion of the Planning and Zoning Division Staff that this request be <u>approved</u>. The proposed district is the culmination of a great deal of study by the town, county and area stakeholders with significant adjustments to reflect the use desires of the neighborhood. The maximum density of the development is capped at 230 units which is less than the Low Density Residential and Environmental categories would yield. This special district provides many requirements for detailed study to ensure that any future rezoning to this zoning district is only executed after demonstration that proper access, infrastructure and natural resource considerations are satisfied. Planning & Zoning staff feel that the district allows for reasonable use of a property that has a unique position along both I-94 and residential neighborhoods.

Respectfully submitted,

Jason Fruth

Jason Fruth Planning and Zoning Manager

Attachment:

Town of Delafield Ordinance No. 2022-04

Exhibit A

JF:kb

N:\PRKANDLU\PLANNING AND ZONING\REZONES\STAFF REPORTS\RZ114 T DELAFIELD BOARD TEXT AMENDMENT DLT;DOC

6

STATE OF WISCONSIN

TOWN OF DELAFIELD

WAUKESHA COUNTY

ORDINANCE NO. 2022-04

AN ORDINANCE TO CREATE SECTION 17.04 5. R. ENTITLED "PLANNED DEVELOPMENT DISTRICT NO. 1" OF THE TOWN OF DELAFIELD MUNICIPAL CODE

WHEREAS, the Town of Delafield Comprehensive Plan, specifically, the Land Use Plan, allows for the designation of mixed use in the Town, and

WHEREAS, the Plan Commission determined that it would be in the public interest to develop a planned development zoning classification to be used in conjunction with lands designated Mixed Use on the Town's Land Use Plan, and

WHEREAS, a series of meetings and public hearings were held concerning the possible planned development district, beginning in 2019; this process included stakeholder meetings organized by Waukesha County, followed by additional meetings held by the Town Plan Commission and Town Board, with numerous revisions being made to the proposed ordinance to address issues and concerns raised by the public and other stakeholders; and

WHEREAS, more than three years after this process began, a final ordinance now has been proposed for adoption as described herein; and

WHEREAS, upon publication of a Class 2 Notice per Chapter 985 Wisconsin Statutes once each week for two consecutive weeks prior to the hearing, and notice to the clerk of every contiguous municipality as required by Wisconsin Statutes Section 62.23(7)(d), the Town Board and Town Plan Commission held a joint public hearing to consider input regarding the planned development no. 1 zoning district on October 4th, 2022; and

WHEREAS, on October 4th, 2022, the Town Plan Commission recommended to the Town Board that the ordinance be adopted; and

WHEREAS, the Town Board finds that the proposed creation of a planned development district no. 1 in the Town Zoning Code is not a down zoning ordinance because it does not decrease the development density of land and it does not reduce the permitted uses of land, and therefore the super majority requirement of Section 66.10015, Wisconsin Statutes, does not apply to this ordinance; and

WHEREAS, having determined that all procedural requirements and notice requirements have been satisfied, having given the matter due consideration, and having based its determination on the effect of adopting the such zoning code amendments on the health, safety and welfare of the community, and the immediate neighborhood in which said use will be located, and having given due consideration to the municipal problems involved as well as the impact on the surrounding properties as to noise, dust, smoke and odor, and others, hereby determine that the zoning amendments will not violate the spirit or intent of the Zoning Code for the Town of Delafield, will not be contrary to the public health, safety or general welfare of the Town of Delafield, will not be hazardous, harmful, noxious, offensive and will not for any other reason cause a substantial adverse effect on the property values and general desirability of the neighborhoods within the Town, and will be consistent with the Town of Delafield Comprehensive Plan.

NOW, THEREFORE, the Town Board of the Town of Delafield, Waukesha County, Wisconsin DOES HEREBY ORDAIN as follows:

1

SECTION 17.04(5)(R) PLANNED DEVELOPMENT DISTRICT #1

1. STATEMENT OF INTENT

This district is intended to accommodate the development of a mixed-use neighborhood. The district provides opportunities for the development of a variety of residential, and open space uses in a cohesive environment. A heightened level of planning is required, including but not limited to, open space requirements, design standards and landscaping to ensure an attractive development. The district is intended to achieve the following:

- Provide for mixed residential use in an attractive, integrated environment which is complimentary to the surroundings.
- Preserve the natural environment by conserving environmental corridor areas, wetlands and tree lines designated for preservation to the extent practicable.
- Provide for landscape buffers along Glen Cove Rd., Elmhurst Rd. and Golf Rd. to ensure harmony
 with surrounding neighborhoods
- Provide for a trail network that links existing neighborhoods, individual development sites and the Lake Country Trail.
- Mitigate traffic impacts by splitting access between both local roads and the county trunk highway system.
- Provide a heightened level of site design and connectivity between development sites.
- Provide a broad range of potential living unit options that will accommodate residents of varying ages.

2. APPLICABILITY

This district is available to be applied solely to the area depicted in Map 1, attached hereto and incorporated herein by reference, which is comprised of approximately 152 acres, and referred to herein as the Eligible District. Prior to the Planned Development District #1 designation being applied to any lands, the Eligible District must be rezoned to the Planned Development District #1 and a General Development Plan must be approved subject to the procedural requirements of Section 17.04(5)(R)(4). Any rezoning application to this district shall include all of the territory of the Eligible District as defined herein.

Nothing herein shall be interpreted to prevent territory within the Eligible District from being rezoned to other zoning district designations as may be allowed by the Town of Delafield Zoning Code. Piecemeal rezoning and development of portions of the Eligible District may prevent the land from being rezoned to this district, however, because this district requires planned development of all of the Eligible District together.

The Waukesha County Shoreland and Floodland Protection Ordinance governs any lands within 300' of a navigable stream, 1,000' from a lake or public pond or to the full extent of the floodplain if a greater distance.

3. **DEFINITIONS**

Certain terms are defined as follows, for purposes of this Section 17.04(5)(R) Planned Development District # 1 only. If the terms defined herein differ from definitions provided elsewhere in the Town of Delafield Municipal Code, the definition stated herein shall control within this district.

Accessory Building – a detached building or structure that is incidental to the permitted uses in the zoning district and located upon the same lot occupied by the principal building or structure.

Applicant - the proposed developer and all owners of the land included within the Eligible District.

<u>Clubhouse</u> – a structure specifically designated for residents of a specific development, for recreational activities, social events, or other uses defined in the covenants of a development.

<u>Condominiums (also Condos)</u> - Homes created by the filing of a condominium plat. Structures designated to be occupied by no more than four (4) families living independently from each other.

Eligible District -- The area depicted in Map 1, attached hereto and incorporated herein by reference, which is comprised of approximately 152 acres; subject to the following possible exclusion. Approximately 8 acres of land located in the Northwest corner of the land depicted in Map 1 may be excluded from the Eligible District lands and separately improved with up to 8 single family residential lots around a cul-de-sac extension of Crooked Creek Road, effective upon satisfying all land division and rezoning requirements for such separate development.

<u>General Development Plan (GDP)</u> – A general overview of a development being proposed to be submitted with a rezone request. The overview shall be subject to the provisions described in Section 4(b) of this ordinance.

Minimum Average Lot Width – The average horizontal distance measured between side lot lines at the established Base Setback Line and the rear lot line. The Zoning Administrator shall determine where to measure lot width on an irregular shaped lot. A newly created Lot shall be at least as wide as the specified minimum average width for a distance of at least one-half the length of the lot.

<u>Pre-Petition Meeting</u> — One or more meeting(s) prior to the submittal of a rezone petition with the Applicant, Town staff and County staff, for the purpose of discussing code compliance requirements, review procedures and project approval schedule and any other matter.

Road Access Plan – A plan showing the road layout of the development showing access points to other roadways. The Road Access Plan shall be submitted with the GDP, and is subject to the provisions described in Section 4(b) of this ordinance.

<u>Sewer Study</u> – A study performed by a firm approved by Town staff, providing recommendations for required improvements to the sanitary system to assure adequate sanitary sewer capacity to service a development and maintain adequate capacity levels in the sanitary district for future development, as determined by the Town staff, in conjunction with the Lake Pewaukee Sanitary District.

Single-Family Low Density - Single-Family homes, with minimum lot sizes of 20,000 square feet.

Single-Family Low-Medium Density (15,000)— Single-Family homes with minimum lot sizes of 15,000 square feet.

Single-Family Medium Density (10,000) - Single-Family homes with minimum lot sizes of 10,000 square feet.

Specific Development Plan (SDP) — A detailed site plan, to be submitted following the submittal and approval of a GDP. The site plan could be in the form of a preliminary plat or preliminary condominium plat. The SDP shall be subject to the provisions described in Section 4(c) of this ordinance.

<u>Traffic Impact Analysis</u> — An engineering study that determines the potential impacts the expected traffic of a proposed traffic generator will have on the surrounding roadway network. The study includes a recommendation of roadway improvements that may be necessary to accommodate the additional traffic. A complete analysis includes an estimation of future traffic with and without the proposed generator, analysis of traffic impacts, and recommended roadway improvements which may be necessary to accommodate the expected traffic. The analysis shall evaluate a variety of access points in the development.

4. PROCEDURE

- a. Pre-Petition Meeting: Prior to submitting a petition for rezoning to the Planned Development District #1, the Applicant shall meet with Town staff and County staff for a Pre-Petition Meeting.
- b. Rezone petition- General Development Plan (GDP). Following the Pre-Petition Meeting, the Applicant shall file a petition with the Town and County for a rezone to the Planned Development District #1. The application shall be signed by the Applicant as defined herein. The application shall include GDP materials as specified below.

As part of the rezoning petition review, the GDP shall be reviewed and approved, denied, or conditionally approved by the Town Board upon receipt of a recommendation from the Town Plan Commission. No construction of any improvement, whether public or private, or site development, shall commence, and the rezoning shall not be effective, unless and until the GDP including all of the materials specified below are approved or conditionally approved by the Town Board.

- General Development Plan Drawing. The drawing shall include but not be limited to exterior boundaries, existing and proposed street rights of way, parcel dimensions and sizes, environmental corridor, wetlands, floodplain, contours, natural features, proposed open spaces, and proposed parks.
- 2) Open space and natural resource protection plan.
- 3) Traffic Impact Analysis. The Town of Delafield and/or Waukesha County may require improvements recommended in the Traffic Impact Analysis be implemented for the development.
- 4) Road Access Plan. The plan shall show access points to Golf Road, Elmhurst Road and Glen Cove Road. Access points shall be sited in a manner to ensure safety with consideration of site distance and intersection spacing. The road network shall provide expedient access to higher intensity uses from Golf Road to the greatest degree practicable in order to minimize traffic impacts to Elmhurst Road and Glen Cove Road. Zone 3 shall require either 1 access to Golf Road and Glen Cove, or 2 accesses to Golf Road.
- 5) Sanitary Sewer Plan. The existing sewer system was designed for a density of 7 people per acre based on the entire 152-acre development; adequate sewer capacity must be demonstrated. All development shall be served by public sewer. The Applicant shall work with Lake Pewaukee Sanitary District and pay all costs associated with a Sewer Study and any necessary Project necessitated upgrades to the sewer conveyance system and lift stations, and to obtain written documentation from Lake Pewaukee Sanitary District confirming the higher density development can be successfully served by municipal sewer.
- 6) Water Study. All State laws and administrative rules related to private wells and groundwater supply shall be complied with by the Applicant. The Applicant shall demonstrate that the Southeastern Wisconsin Regional Planning Commission, State Department of Natural Resources and the Lake Pewaukee Sanitary District have been consulted with regards to anticipated water table impacts of any planned private water supply. The water study must demonstrate to the satisfaction of the Town Planning Commission and Town Engineer, that a private water supply will adequately serve the Project depicted in the GDP, and not adversely impact private wells in the area or other natural resources. Alternative water sources shall be considered by the Town Plan Commission and Town Board and the County Zoning Administrator if requested by the Applicant. The Town of Delafield and Waukesha County

may require improvements recommended in the water study to be implemented by the Applicant as a result of the Project depicted in the GDP.

- 7) Preliminary Stormwater Plan. The Applicant must demonstrate that the plan has been reviewed and commented on by the Waukesha County Land Resources Division for any phases of the project that will be brought forward in conjunction with the rezone request. The plan shall show which development phases are expected to be served by on-site stormwater facilities along with those anticipated to be served by shared stormwater facilities.
- 8) Bike and Pedestrian Plan. The plan must include a west connection in the vicinity of Brookstone Circle and a northeast connection to the Lake Country Trail. Trail segments shall be constructed in conjunction with the development of the respective development phase and shall connect to existing or future adjacent phases. Individual phases of the project shall provide connections to the main planned trail artery that will generally connect the neighborhoods to the west and the Lake Country Trail to the northeast.
- 9) Active Recreation Plan. An active recreation area that is a minimum of 0.5 acres in area, such as a small neighborhood pocket park, would be desirable and may be required based upon the nature and intensity of the proposed uses. The Town Board, upon receipt of a recommendation of the Town Plan Commission and County Zoning Administrator shall consider the Applicant's plan and determine the location, size, components, ownership and maintenance of the active recreation area. The recreation area may be located within a designated natural resource protection area, provided that a tree inventory is provided to demonstrate that the disturbance will not unduly harm mature trees.

c. Specific Development Plan

If rezoning and a General Development Plan have been approved, an application for Specific Development Plan approval for any portion of the project shall accompany a site plan application. The Town Board, upon receipt of a recommendation of the Town Plan Commission and County Zoning Administrator, shall approve, deny, or conditionally approve the following detailed plans as part of the Specific Development Plan review process. A General Development Plan shall not have an expiration date unless specified by the Town Board. However, substantial changes to a General Development Plan shall require approval of a revised General Development Plan prior to approval of Specific Development Plans.

- 1) Detailed site plan
- 2) Architectural plans for Condos and the Clubhouse
- 3) Landscape plans
- 4) Grading plans
- 5) Preliminary Stormwater Plan for any phases that were not reviewed as part of the General Development Plan.
- 6) Final Stormwater Plan
- 7) Natural resource protection and open space plan.
- 8) Parking plans
- 9) Signage plans
- 10) Traffic plans. If proposed uses or densities differ from those that were assumed in the Traffic Impact Analysis as part of the General Development Plan, a revised Traffic Impact Analysis shall be prepared and reviewed and approved by the town and county.
- 11) Bike and pedestrian plan in accordance with Section 4(b)(8).
- 12) Lighting plan.

5. USE REGULATIONS

Four (4) use zones have been established within the district, as depicted in Map 1 The uses provided for in each use zone are identified in the table below.

	Allowable Uses			
	Single-Family Low Density	Residential Single- Family Low-Medium Density (15,000)	Single-Family Medium Density (10,000)	Condos
Zone 1	Permitted		•	-
Zone 2	Permitted	Permitted	-	»
Zone 3	Permitted	Permitted	Permitted	Permitted
Zone 4	Permitted	Permitted	Permitted	Permitted

6. DENSITY

a. Single-Family and Condominium residential densities: The table below identifies maximum residential use densities. Maximum project density shall be capped at 230 units; unless the single family lots around a cul-de-sac extension of Crooked Creek Road have been separately developed as described in Section 17.04(5)(R)2, in which case the maximum project density shall be capped at 222 units.

Maximum Dwelling Unit Per Acre/ Minimum Lot Size

Zone	Single-Family min lot size (sq. ft.)	Condos (units/acre)	
Zone 1	20,000	N/A	
Zone 2	15,000	N/A	
Zone 3	10,000	4	
Zone 4	10,000	4	

7. BUILDING LOCATION

- a. Offsets and Road Setback for external roadways: Minimum road setback requirements for structures are specified in the tables below. The base setback line shall be measured thirty-three (33) feet from the centerline of a local road or 75' from the center point of a cul-de-sac. Setbacks are measured from the base setback line. For all streets or highways for which the ultimate width has been established by the Highway Width Ordinance of Waukesha County, the base setback line shall be located at a distance from the centerline equal to one-half such established width as designated on the "Established Street and Highway Width Map of Waukesha County."
 - 1. Road Setbacks for Golf Road (CTH DR), Glen Cove Rd. and Elmhurst Rd.

Required Offsets and Setbacks from external roadways

Road Frontage	Minimum Road Setback
Golf Road (CTH DR)	100'
Glen Cove Rd.	100'
Elmhurst Rd.	50'

b. Offsets and Road Setbacks for internal roadways. The table below contains setback requirements for internal public roads and side and rear offsets. Setbacks from private roads shall be determined by the Town Board upon the recommendation of the Town Plan Commission and the County Zoning Administrator as part of the Specific Development Plan review:

Required Setbacks from public internal development roadways and Offsets (excludes CTH DR, Elmhurst Rd, Glen Cove Rd.)

Use Type	Minimum Road Setback	Side Offset	Rear Offset
Single-Family Low Density	35'	15'	20'
Single-Family Low-Medium Density (15,000))	25'	12.5'	20°
Single-Family Medium Density (10,000)	25'	10'	20'
Single Family Condos	25'	15' (building to building)	N/A
Duplex or 4 Family Condos	25'	20' (building to building)	N/A
Clubhouse		40' (building to building)	

1. Wetland and Floodplain Setback/Offset:

Wetlands and Floodplain setbacks/offsets within the Planned Development District are subject to the standards below rather than the wetland and floodplain setbacks established elsewhere in Section 17.

- A. Wetlands Setback/Offset: Seventy-five (75) feet minimum.
- B. Floodplain Setback/Offset: Thirty-five (35) feet minimum from the 1% regional flood elevation.

8. HEIGHT/BULK REGULATIONS

a. <u>Building Height.</u> All building heights are subject to the Town's Zoning Code height requirements outlined in Section 17.03 6.

Base Height Regulations

Building Type	Maximum Base Height
Single-family Low Density	30'
Single-Family Low-Medium Density (15,000)	30'
Single-Family Medium Density (10,000)	30'
Condos	30'
Accessory Buildings	12'
Clubhouse	30'

Referred on: 03/21/23 File Number: 178-O-001 Re

b. <u>Accessory Building Height</u>: Accessory Building heights are subject to the Town's Zoning Code height requirements outlined in Section 17.03 6.

9. AREA REGULATIONS

a. Floor Area and Building Footprint:

Minimum Floor Area shall be measured at each level from the outside edge of wall to outside edge of wall. Basements, exterior balconies, unenclosed porches, and garages shall not be included in the minimum Floor Area calculation.

- 1. Minimum Floor Area required for Single-family Dwellings:
 - i. One-story structure, 1,200 square feet.
 - ii. All other structures: Area must comply with requirements of Section 17.03 5 (A).
- 2. Maximum Building Footprint permitted:

Building footprint is defined as the surface area of all roofed structures per use type, except for the area of a roof overhang that measures twenty-four inches (24") or less in depth.

Use Type	Maximum Footprint
Single-Family Low Density	17.5% per lot
Single-Family Low-Medium Density (15,000)	25% per lot
Single-Family Medium Density (10,000)	30%
Condos	25%

b. Lot size. Minimum lot area and Minimum Average Lot Width shall comply with the requirements below. Minimum Average Lot Width is the average horizontal distance measured between side lot lines at the established base setback line and the rear lot line or ordinary high-water mark of a navigable waterway. The Town Engineer shall determine where to measure lot width of an irregular shaped lot.

Minimum Average Lot Width

Single-Family Low Density	100 feet
Single-Family Low- Medium Density (15,000)	90 feet
Single-family Medium Density (10,000)	75 feet
Condos	N/A

10. OPEN SPACE FOR DEVELOPMENT SITE

a. The table below depicts the percentage of a total development site that must be conserved in open space. Lowland open space acreage, which includes wetlands and floodplains, shall be multiplied by 0.2 to determine the open space credit for lowland areas. The specified open space requirements

are unique for single family development as compared to other use types. Open space for single family residential development areas must be provided in commonly held outlots.

Use Type	Percent of Development Site
Single-Family Low Density	30%
Single-Family Low-Medium Density (15,000)	30%
Single-Family Medium Density (10,000)	35%
Condos	60%

b. Natural Resource Preservation

All areas of Environmental Corridor (EC), wetlands, non-invasive species, tree lines and other wooded areas that are designated for preservation on Map 2, attached hereto and incorporated herein by reference, shall be preserved as described on said map. Map 2 shows approximated boundaries of these resources. Field determined and surveyed boundaries of the EC shall constitute the regulated boundaries if determined in the field to be larger than the generalized boundaries depicted on Map 2. Field determined and surveyed boundaries of wetlands shall constitute the regulated wetland boundaries. EC and wetlands shall be conserved within outlots to the maximum extent practicable when located on properties developed for single family use. Any EC or wetland area to be located on a private single-family residential lot shall be conserved via preservation restrictions that must be recorded in the Waukesha County Register of Deeds Office.

Limited disturbance of EC and wetlands to accommodate road crossings and recreational paths or features shall be permitted pursuant to approval by the Town Plan Commission and County Zoning Administrator Removal of invasive species such as Buckthorn and Honeysuckle is permitted, however, large-scale removal of invasive species shall only be permitted provided that a restoration plan is submitted to and reviewed and approved by the Town Plan Commission and County Zoning Administrator. If invasive or undesirable species dominate a tree line, replacement plantings may be required if cutting or removal is proposed. Incremental removal of said vegetation may be required to preserve the overall integrity of the tree line. The Town Plan Commission and County Zoning Administrator may authorize the removal of Box Elder or other undesirable trees from tree lines, but native deciduous trees shall be required to be planted at a minimum size of 2" diameter at breast height with number and location of replacement trees to be determined by site conditions, overall landscape plan submitted and subject to review of the Town Plan Commission and County Zoning Administrator.

c. Landscape Buffers

Landscape buffers shall be provided along the existing external roadways (Glen Cove Rd., Elmhurst Rd., Golf Rd.) as specified on Map 2. A landscape plan shall be prepared for the respective segment of the landscape buffers as phases are developed. Landscaping shall include a mix of trees, shrubs and ground cover vegetation. Those segments along Glen Cove Rd. and Elmhurst Rd. that are in view of adjacent residences shall contain tree planting that will provide an effective visual screen. Berms may also be used to assist in providing visual separation. The landscape plans shall be reviewed and approved by the Town Plan Commission and County Zoning Administrator. Landscape buffers shall be contained within commonly held outlots where the subject lands are proposed for single-family subdivision use. Plantings and berms shall not obstruct vision at intersections. Lands that must be dedicated to achieving compliance with the Street and

Highway Width Map for Waukesha County shall not be counted in contributing to the required buffer width.

11. SIGNAGE REGULATIONS

Signage regulations shall be in accordance with Section 17.08 (Signs) with the following exceptions. Free standing signage is limited to monument style only, with the exception of small wayfinding signage. Signage within individual project phases shall be complimentary to signage in other phases.

12. PARKING REGULATIONS

The parking regulations of Section 17.09 shall be adhered to with the following additional requirements. Parking demand projections shall be supplied by the Applicant to aid in analyzing the appropriateness of flexing the requirements of Section 17.09.

Screening. All Clubhouse parking areas must be screened from abutting zones with vegetation that is a minimum of three feet in height at time of planting and landscaping shall be provided between parking areas and roadways with a landscape plan being subject to review of the Town Plan Commission and the County Zoning Administrator. If the landscaping areas are within established vision corner easements, the height of vegetation may be reduced to comply with easement requirements.

Landscape Islands. Any parking lot that contains twenty (20) or more stalls shall provide interior site landscaping. The end of every parking aisle shall typically have a landscaped island and no more than fifteen (15) parking spaces shall be provided between landscape islands unless this requirement is waived because of unique conditions. Landscape islands shall generally be a minimum of 325 square feet in area for double parking rows or 160 square feet in area for single parking rows.

13. OPEN SPACE FOR EACH LOT

The amount of open space, as defined by 17.02 of the Town Code, on a lot shall be limited as specified within the table below. The following surface types shall count as impervious surface: buildings, porches, roads, driveways, patios, decks, retaining walls, gravel drives, gravel parking areas, swimming pools and any other hard surface.

Use Type	Open Space Minimum (as % of lot area)
Single-Family- Low Density	70%
Single-Family Low Density (15,000)	60%*
Single-Family Medium Density (10,000)	60%
Condos	60%

^{*}Per State shoreland zoning law, the amount of impervious surface is limited to 30% on any riparian lot and any lot that is completely within 300' of the ordinary high-water mark of a navigable stream.

- 14. **DUMPSTER ENCLOSURES**: All dumpsters shall be enclosed with solid fencing or walls and shall be screened with landscaping. Materials used for the dumpster enclosure shall be similar and compatible with the main building architectural materials.
- 15. ROAD LAYOUT: Internal streets must be designed in a manner to discourage cut-through traffic from adjacent neighborhoods to ensure that access points to Golf Rd. are not unduly burdened with congestion. Traffic calming measures (landscape bump outs, visually conspicuous crosswalks, narrow streets, etc.) may be required in order to provide for safe and efficient traffic circulation. A minimum of two access points to Golf Road must be provided. Access location points are subject to considerations

10

- of a traffic impact study and subject to the approval of the Town and Waukesha County. The roadway serving Zone 1 shall be an extension of Crooked Creek Rd. terminating in a cul-de-sac within that zone.
- 16. CUL-DE-SAC LENGTH. The planned extension of Crooked Creek Rd. will terminate in an extended cul-de-sac. Crooked Creek Rd. is authorized to exceed 1000°. Any other cu-de-sac that will terminate more than 1000° feet from its nearest outlet shall be reviewed and approved, denied, or conditionally approved by the Town Board, upon recommendation of the Town Plan Commission, with input from the Town Highway Superintendent and Lake Country Fire and Rescue department to ensure that adequate emergency access is available.
- 17. **DEVELOPMENT AGREEMENT.** The Applicant shall enter into a development agreement that specifies the duties and obligations of both parties with respect to development in the district. The Town may require the Applicant to provide a financial guarantee for completion of public improvements and private improvements the Town believes are necessary for completion of the project.

SECTION 2: The above zoning code amendment is conditioned upon the following conditions, which must be met or this ordinance is null and void:

- Subject to Acceptance. Subject to all of the owners of all of the Eligible District acknowledging
 in writing that they have received a copy of this ordinance, that they understand and accept the
 creation of this district as described, and further accept for themselves and their successors and
 assigns the impact this ordinance may have on their property.
- 2. 90 Days to Satisfy Condition. Subject to the Applicant satisfying the aforementioned acceptance condition within 90 days of the Town Board adopting this ordinance, unless extended by the Town Board.
- 3. Waukesha County Approval. Subject to this ordinance being approved by the Waukesha County Board, as required by Section 60.62(3)(b), Wisconsin Statutes.

SECTION 3. The Town Administrator is hereby authorized and directed to note this Planned Development District Number 1 in the Official Zoning Code of the Town of Delafield upon satisfaction of the conditions described in Section 2.

SECTION 4. SEVERABILITY.

The several sections of this ordinance are declared to be severable. If any section or portion thereof shall be declared by a decision of competent jurisdiction to be invalid, unlawful or unenforceable, such decision shall apply only to the specific section of portion thereof directly specified in the decision, and shall not affect the validity of any other provisions, sections or portions thereof of the ordinance. The remainder of the ordinance shall remain in full force and effect. Any other ordinances whose terms are in conflict with the provisions of this ordinance are hereby repealed as to those terms that conflict.

SECTION 5. EFFECTIVE DATE.

The procedures of Section 1 paragraph 4 of this ordinance and all standards of this ordinance applicable to a rezoning application shall be effective from and after passage and publication, however no rezoning to Planned Development District #1 shall be effective until this ordinance is fully effective as follows. This ordinance shall be in full force and effect from and after its passage and publication following satisfaction of the conditions stated in Section 2, and this ordinance is null and void if said conditions are not complied with on the terms and conditions stated herein.

Dated this 10th day of January, 202236.

TOWN OF DILAFIELD


(auch A.)

Ronald A. Troy, Town Chairman

ATTEST:

Dan Green, Town Administrator/Clerk/Treasurer


This ordinance posted or published 1/10/2023

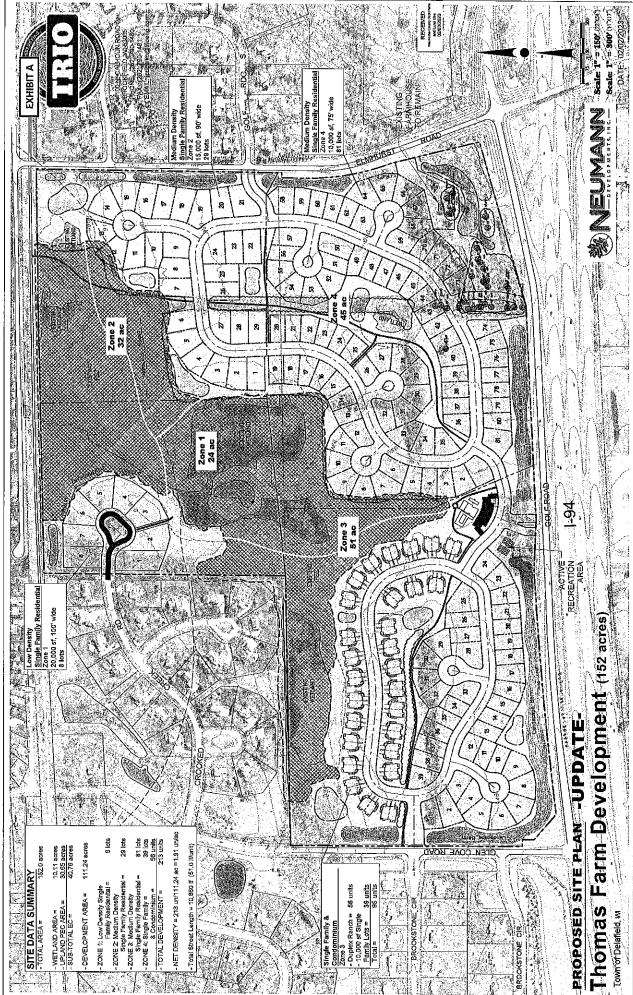


Map 1: Planned Development District No. 1 Use Zones



Prepared by the Waukesha County, Department of Parks and Land Use September 22, 2022





File Number: 178-0-001

Referred on; 03/21/23

VOTE RESULTS

S NO 17 YES

0 ABSTAIN

3 ABSENT

Ordinance 178-0-001

Amend the Text of the Town of Delafield Zoning Code by Creating Section 17.04 5. R. Planned Development D Passed By Majority Vote

D20 - Schellinger D19 - Enriquez AYE D10 - Thieme AYE AYE D2 - Weil D1 - Foti

AYE AA D11 - Howard

D12 - Wolff

AYE

D3 - Morris

D4 - Batzko

D5 - Grant

D6 - Walz

AYE

NAY

ABSENT

AYE

D23 - Hammitt

D22 - Szpara

AYE

MA

D25 - Johnson

AYE

D24 - Bangs

AYE

D21 - Gaughan

NAY

AYE

AYE D14 - Mommaerts D13 - Decker

AYE AYE **D15 - Kolb**

D16 - Crowley D17 - Meier

ABSENT

NAY

D8 - Koremenos

D9 - Heinrich

D7 - LaFontain

AYE

D18 - Nelson

AYE

ABSENT

AYE

2nd Meeting, 178th Year of the County Board of Supervisors - May 23 2023 07:58:46 Properties

May 23, 2023

