ENROLLED ORDINANCE 177-33

APPROVE EASEMENT TO WISCONSIN ELECTRIC POWER COMPANY TO CONSTRUCT, INSTALL, OPERATE, MAINTAIN, REPAIR, REPLACE AND EXTEND UNDERGROUND UTILITY FACILITIES ON WAUKESHA COUNTY PROPERTY KNOWN AS THE BUGLINE RECREATION TRAIL

WHEREAS, Wisconsin Electric Power Company, d/b/a We Energies, has requested to construct, install, operate, maintain, repair, replace and extend underground utility facilities within Waukesha County property, known as the Bugline Recreation Trail; and

WHEREAS, the easement area is described as a strip of land ten (10) feet in width being a part of Grantor's premises abutting the north side of Custer Lane and located in the Southeast 1/4 of Section 8, Township 8 North, Range 20 East, in the Village of Lannon, Waukesha County, Wisconsin; said premises are more particularly described in that certain Quit Claim Deed recorded in the office of the Register of Deeds for Waukesha County on December 15, 1978 as Document No. 1076278; and

WHEREAS, it is deemed necessary to allow We Energies to construct, install, operate, maintain, repair, replace and extend underground utility facilities on Waukesha County's land for the purpose of transmitting electric energy, signals, television and telecommunication services, including the customary growth and replacement thereof; and

WHEREAS, it is necessary to provide an easement from Waukesha County to We Energies for the purpose of constructing, installing, operating, maintaining, repairing, replacing and extending underground utility facilities on County-owned land.

THE COUNTY BOARD OF SUPERVISORS OF THE COUNTY OF WAUKESHA ORDAINS that Waukesha County's grant of an Underground Utility Easement ("Easement") to Wisconsin Electric Power Company, which will be recorded in the Office of the Register of Deeds, is hereby approved.

BE IT FURTHER ORDAINED that the Director of Parks and Land Use may execute the Easement on behalf of Waukesha County, together with any other documents necessary to accomplish the intended transaction.

File Number: 177-O-034

APPROVE EASEMENT TO WISCONSIN ELECTRIC POWER COMPANY TO CONSTRUCT, INSTALL, OPERATE, MAINTAIN, REPAIR, REPLACE AND EXTEND UNDERGROUND UTILITY FACILITIES ON WAUKESHA COUNTY PROPERTY KNOWN AS THE BUGLINE RECREATION TRAIL

	Presented by: Land Use, Parks, and Environment Committee	
	THA MIL	
	Thomas A. Michalski, Chair	
(Jelling Grant	
-	Jennifer Grant	
	Mistine M. Howard	
	Christine M. Howard	
	John L. Toll	
	Robert L. Kolb	
	Drian Major	
	Brian Meier /	
	Chris Mommaerts	
,	Ted Wysocki	
	The foregoing legislation adopted by the County Board of Supervisors of Waukesha Wisconsin, was presented to the County Executive on:	County
	Date Mayest 12022, Margaret Warftman, County Clerk	
	Margaret Wantman, County Clerk	
	The foregoing legislation adopted by the County Board of Supervisors of Waukesha Wisconsin, is hereby:	County
	Approved: X Vetoed:	
	D. 6/1/2-10	

Paul Farrow, County Executive

DISTRIBUTION EASEMENT UNDERGROUND

Document Number

WR NO.

4667688

IO NO. 52890

For good and valuable consideration, the receipt and sufficiency of which are hereby acknowledged, WAUKESHA COUNTY, a municipal corporation, hereinafter referred to as "Grantor", owner of land, hereby grants and warrants to WISCONSIN ELECTRIC POWER COMPANY, a Wisconsin corporation doing business as We Energies, hereinafter referred to as "Grantee", a permanent easement upon, within, beneath, over and across a part of Grantor's land hereinafter referred to as "easement area".

The easement area is described as a strip of land ten (10) feet in width being a part of Grantor's premises abutting the north side of Custer Lane and located in the Southeast 1/4 of Section 8, Township 8 North, Range 20 East, in the Village of Lannon, Waukesha County, Wisconsin; said premises are more particularly described in that certain Quit Claim Deed recorded in the office of the Register of Deeds for Waukesha County on December 15, 1978 as Document No. 1076278.

RETURN TO: We Energies PROPERTY RIGHTS & INFORMATION GROUP 231 W. MICHIGAN STREET, ROOM P277 PO BOX 2046 MILWAUKEE, WI 53201-2046

1. **Purpose:** The purpose of this easement is to construct, install, operate, maintain, repair, replace and extend underground utility facilities, conduit and cables, electric pad-mounted transformers, manhole, electric pad-

MNFV0035994 (Parcel Identification Number)

- and cables, electric pad-mounted transformers, manhole, electric pad-mounted switch-fuse units, electric pad-mounted vacuum fault interrupter, concrete slabs, power pedestals, riser equipment, terminals and markers, together with all necessary and appurtenant equipment under and above ground as deemed necessary by Grantee, all to transmit electric energy, signals, television and telecommunication services, including the customary growth and replacement thereof. Trees, bushes, branches and roots may be trimmed or removed so as not to interfere with Grantee's use of the easement area. Prior to any such trimming, Grantee shall consult with Waukesha County Department of Parks and Land Use in order to minimize any potential negative impacts of the trimming upon trees and bushes. Except in the case of emergency, no trees or bushes may be removed within the easement area without prior approval of the Waukesha County Park System, which approval shall not be unreasonably withheld provided that said removal is reasonably necessary for Grantee's full enjoyment of the rights granted herein. Except in the case of emergency where time is of the essence with regards to power restoration, grantee may not trim, cut down or remove trees outside the easement area without prior approval of the Waukesha County Department of Parks and Land Use.
- 2. Access: Grantee or its agents shall have the right to enter and use Grantor's land with full right of ingress and egress over and across the easement area for the purpose of exercising its rights in the easement area.
- 3. Buildings or Other Structures: Grantor agrees that no structures will be erected in the easement area or in such close proximity to Grantee's facilities as to create a violation of any applicable State of Wisconsin electric codes or any amendments thereto.
- 4. Elevation: Grantor agrees that the elevation of the ground surface existing as of the date of the initial installation of Grantee's facilities within the easement area will not be altered by more than 4 inches without the written consent of Grantee.
- 5. Restoration: Grantee agrees to restore or cause to have restored Grantor's land, as nearly as is reasonably possible, to the condition existing prior to such entry by Grantee or its agents. This restoration, however, does not apply to any trees, bushes, branches or roots for which Grantee has obtained prior approval to remove which may interfere with Grantee's use of the easement area.
- 6. Exercise of Rights: It is agreed that the complete exercise of the rights herein conveyed may be gradual and not fully exercised until some time in the future, and that none of the rights herein granted shall be lost by non-use.

Referred on: 07/07/22 File Number: 177-0-034 Referred to: LU 2

- 7. Consistent Uses Allowed: The Grantor reserves the right to use the easement area for purposes which are not inconsistent with the purpose of this easement nor interfere with the Grantee's full enjoyment of the easement rights granted herein. Grantor reserves the right to grant easement rights to other persons or entities as the Grantor deems appropriate, provided the easement rights are not inconsistent with the purpose of this easement nor interfere with the Grantee's full enjoyment of the easement rights granted herein.
- 8. Continual Operation of Bugline Trail: The County grounds shall at all times remain open for public use. If the Grantee must perform work in any area that will in any way interfere with or detour the travelling public, Grantee will seek prior approval from Grantor, which approval shall not be unreasonably withheld, delayed or denied. Excepting, however, in cases of emergencies when access shall be immediate.
- 9. Indemnification and Hold Harmless: In consideration of the foregoing grant, it is understood that during the time said facilities are located on the premises of the Grantor pursuant to this grant, Grantee will indemnify, save, and hold harmless the Grantor, its successors and assigns, from any and all claims, liabilities, losses, costs, damages or expenses for injury or death of any person and any damages to property arising out of Grantee's exercise of any of its rights under this easement; excepting, however, 1) any claims, liabilities, losses, costs, damages or expenses arising out of the willful acts on the part of the Grantor, its successors and assigns, employees, agents and invitees; and 2) any environmental claims, liabilities, losses, costs, damages or expenses not caused by the construction or operation of said facilities.
- 10. Governing Law: This easement shall be construed and enforced in accordance with the laws of the State of Wisconsin.
- 11. Invalidity: If any term or condition of this easement, or the application of this easement to any person or circumstance, shall be deemed invalid or unenforceable, the remainder of this easement, or the application of the term or condition to persons or circumstances other than those to which it is held invalid or unenforceable, shall not be affected thereby, and each term and condition shall be valid and enforceable to the fullest extent permitted by law.
- 12. Entire Agreement: This easement sets forth the entire understanding of the parties and may not be changed except by a written document executed and acknowledged by all parties to this easement and duly recorded in the Office of the Register of Deeds of Waukesha County, Wisconsin.
- 13. Binding on Future Parties: This grant of easement shall be binding upon and inure to the benefit of the heirs, successors and assigns of all parties hereto.
- 14. Easement Review: Grantor acknowledges receipt of materials which describe Grantor's rights and options in the easement negotiation process and furthermore acknowledges that Grantor has had at least 5 days to review this easement document *or* voluntarily waives the five-day review period.
- 15. Insurance: Grantor acknowledges and accepts that Grantee is self-insured. Grantee agrees to provide Grantor with defense and liability coverage to Grantor on a primary basis as if Grantor was additional insured under a standard Insurance Services Office commercial general liability policy with \$1,000,000 in coverage. Grantee shall require its contractors, subcontractors, agents and assigns entering Grantor's land to maintain statutory worker's compensation, commercial automobile liability, and commercial general liability insurance with Grantor, its boards, commission, agencies, officers, employees, and representatives as additional insured. Commercial general liability and commercial automobile liability shall be in the amount of not less than \$1,000,000 per occurrence.

Referred on: 07/07/22 File Number: 177-O-034 Referred to: LU 3


Grantor: WAUKESHA COUNTY, a municipal corporation (Print name and title): (Print name and title): Personally came before me in ______ County, Wisconsin on _____, ____, the above named ______, the ______ and ______, the _____ of the WAUKESHA COUNTY, a municipal corporation, for the municipal corporation, by its authority, and pursuant to Resolution File No. _____ adopted by its _____ Notary Public Signature, State of Wisconsin Notary Public Name (Typed or Printed)

(NOTARY STAMP/SEAL)

This instrument was drafted by Barb Schaefer on behalf of Wisconsin Electric Power Company, PO Box 2046, Milwaukee, Wisconsin 53201-2046.

My commission expires _____

Referred on: 07/07/22 File Number: 177-O-034 Referred to: LU 4

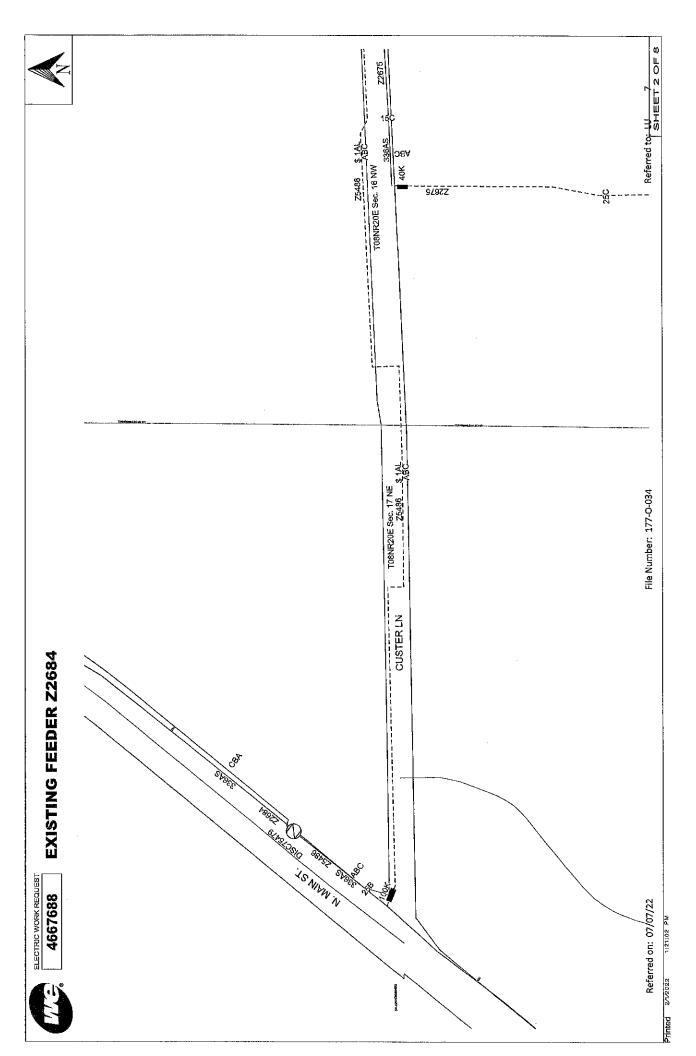


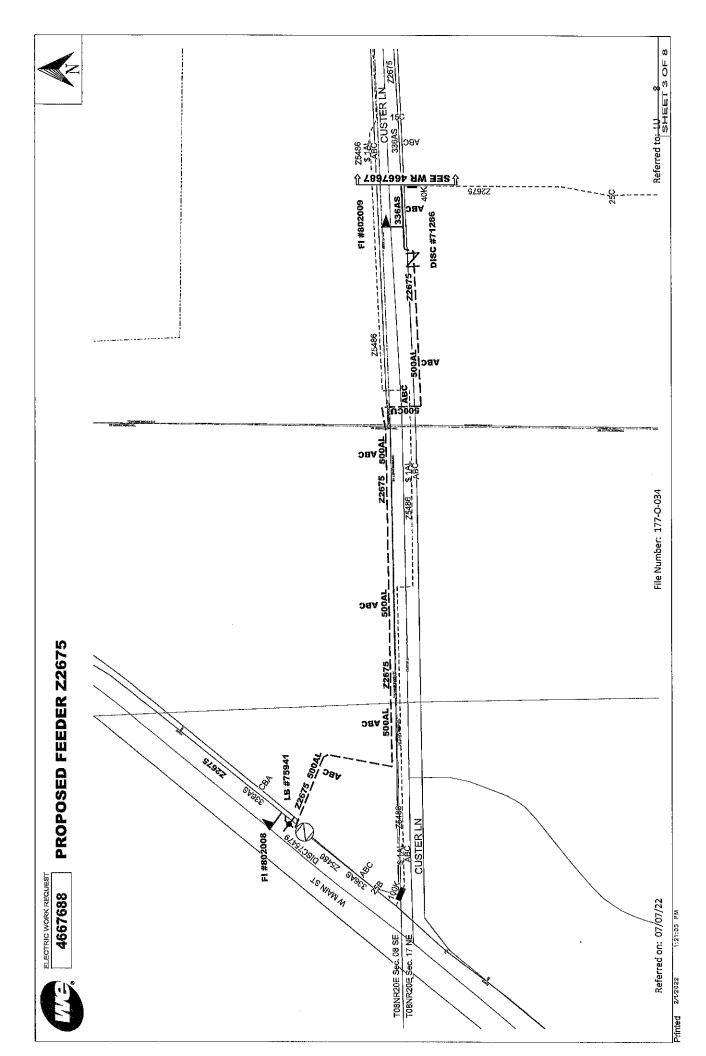
WARNING: Do not use for construction purposes. For underground facility locations call Diggers Hotline in Wisconsin at 1-800-242-8511 or Miss Dig in Michigan at 1-800-482-7171. This document, in whole or in part, may not be reproduced in any form or by any means without the written consent of We Energies - 333 W. Everett St., Rm. A259, Milwaukee, WI 53202

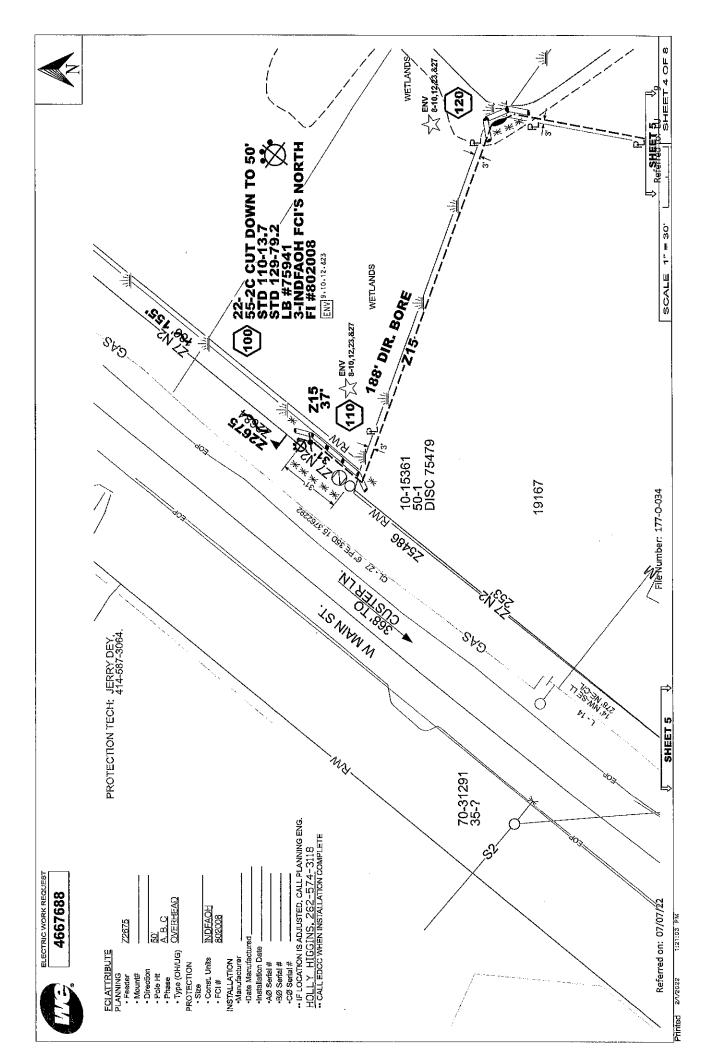
2

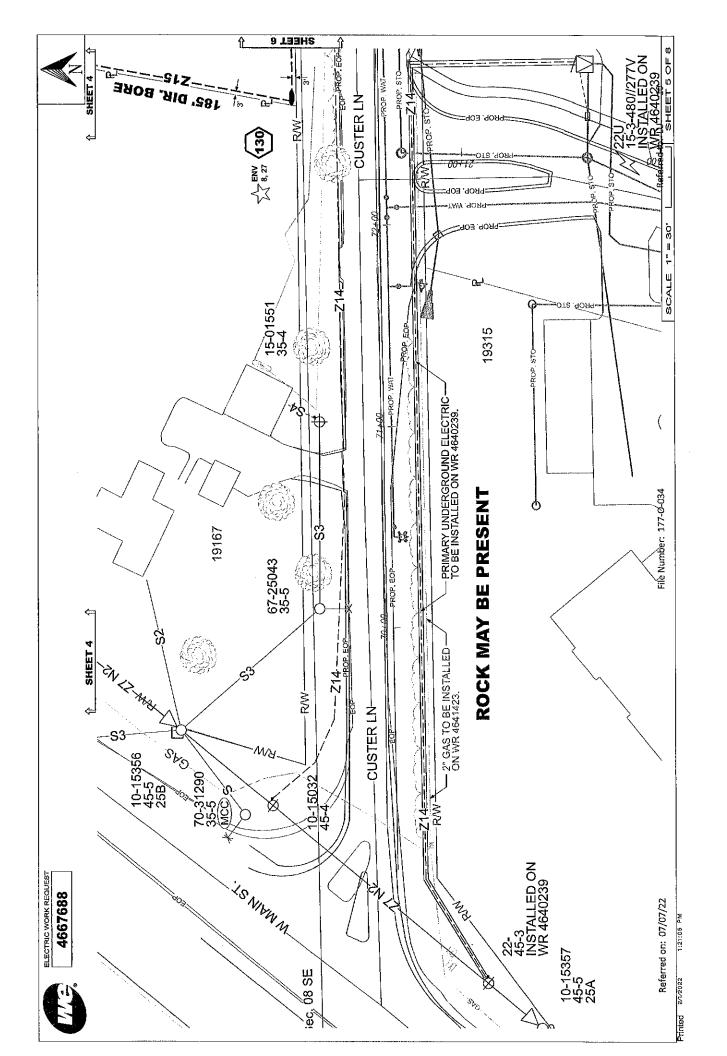
Referred to: LU

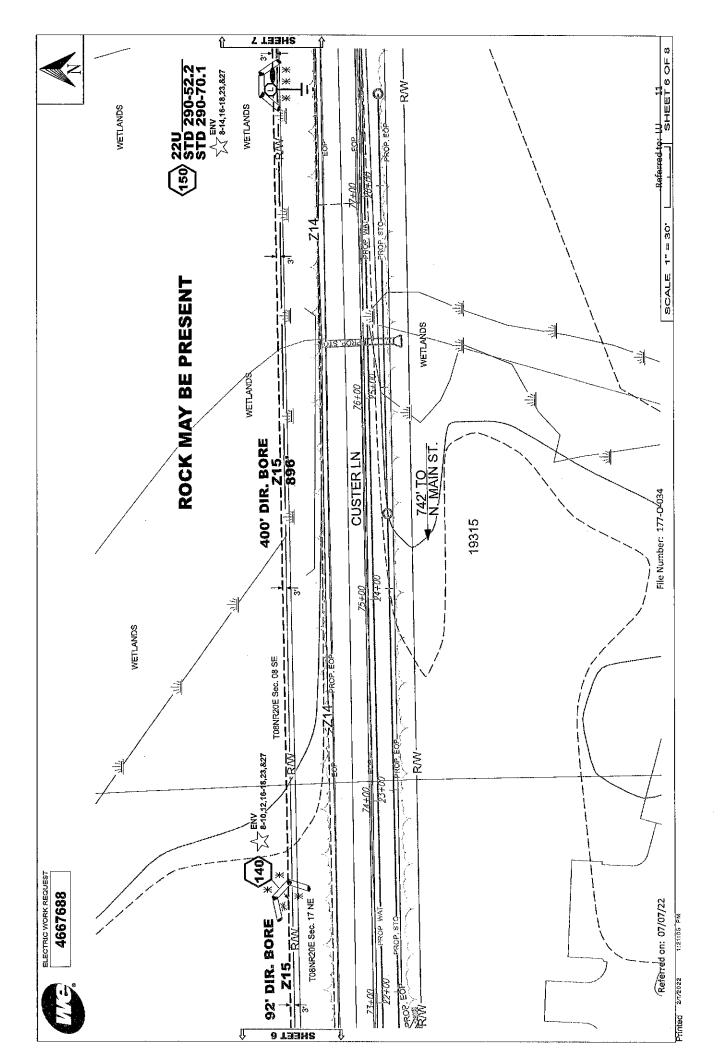
ELECTRIC WORK REQUEST 4667688		
CUST/PROJ NAME: GERNANTOWN SS FEEDER EXITS PROJECT LOCATION: 19167 W. MAIN ST.		
E-MAIL: todd.wiedoff@we-energies.com OFFICE# 262-502-6818		
OPERATING MARS: 402-7 OR-04 EXISTING FEEDER: Z2884-GERMANTOWN SS PROPOSED FEEDER: Z2675-GERMANTOWN SS T-R-S - 4/2: T8N R20E_Sec. 8SE_ C65#		, , , , , , , , , , , , , , , , , , ,
TYPE OF WORK; CONVERSION KY TO KY CABLE REPLACEMENT FEEDER CUT PAYING RELOCATION REBUILD	is Now i	VSS 10 688
STAKING REQUIREMENTS: STAKING REQUIREMENTS: STAKING REQUIREMENTS: STAKING REQUIREMENTS: SHEET 4 SHEET 4		
1 PHASE OH FOOTAGE: NIA 3PHASE OH FOOTAGE: 160' 1 PHASE DB FOOTAGE: NIA 3PHASE DB FOOTAGE: 1770' MUG CONDUIT FOOTAGE: NIA MUG CABLE FOOTAGE: NIA		- 000099
# OF POLE INSTALLATIONS/REPLACEMENTS: 2 # OF URD EQUIPMENT INSTALLATIONS/REPLAC EMENTS/N/A	CUSTERLN	SEM 4
JU COMPANY AT&T PROJECT #: AO256VC CONSTRUCTION CONTACT: NICOLE TRZEBIATOWSKI PHONE # 414-635-741, CELL # EWALL nicole, b, Tacebiatowski@at.com	SHEET 5 SHEET 6 SHEET 7 SHEET 8	iger Pro∣ocis≱@
JU COMPANY TIME WARNER PROJECT #: N/A CONSTRUCTION CONTACT: JOHN BALDE	THE STATE OF THE S	(/ZEM WB
PHONE # 414-908-13330ELL# ENANL john.balde@charter.com RAILROAD PERMITTINGFLAGGING REQUIRED TYES INO		ល ា
AT THIS IS A JUMPP PROJECT THIS IS NOT A JUMPP PROJECT		ork Ma
ROWTO OBTAIN EASEMENT / ADD EASEMENT. SURVEYOR TO STAKE CILAND MARK WIDTH OF EASEMENT ON STAKE ROW TO CONTACT CSTORSIGNER FOR EASEMENT RECS.		₩₩₩
NO NEW EASEMENTS REQUIRED WOTES		.
TABILIZATION SYALL BE PERMANENT SEED AND PROPERLY ANCHORED MUCH, UNLESS , TEMPORARY STABILIZATION SYALL BE SOIL STABILIZER, UNLESS NOTED.	REV. DESCRIPTION	BY DATE
	D DESIGN APPROVED FOR CONSTRUCTION 1 RECSION CONTROL ADDED.	TW 01/07/22
ANCHORED MULCH, UNLESS NOTED. The INSTITUTE STANDED COURTES IN ARRENDED AND TO PREPARE ATTOM WILL NEED TO TAKE PLACE TO RETURN FIELDS TO PRE- CANCED LATTON SOIL STEATURE AND TO BESE CONSTRUCTION BE FAMILY.	9 2 ENVIRONMENTAL NOTES UPDATED.	27112 WT
DINCOLOND LECENTARY PLATESMATS IN WETLANDS OR CROSSING DITCHES. M EXCAVATION. IF STOCKPILE MATERIALS MUST BE PLACED DOWNSLOPE OF		
EXCANATION, PROTECT STOCKPILES WITH TZ WALTES. PROJECT STRETERICATION (OR ARTICLES.)		Referred to: LU 5 SHEET 1 OF 8

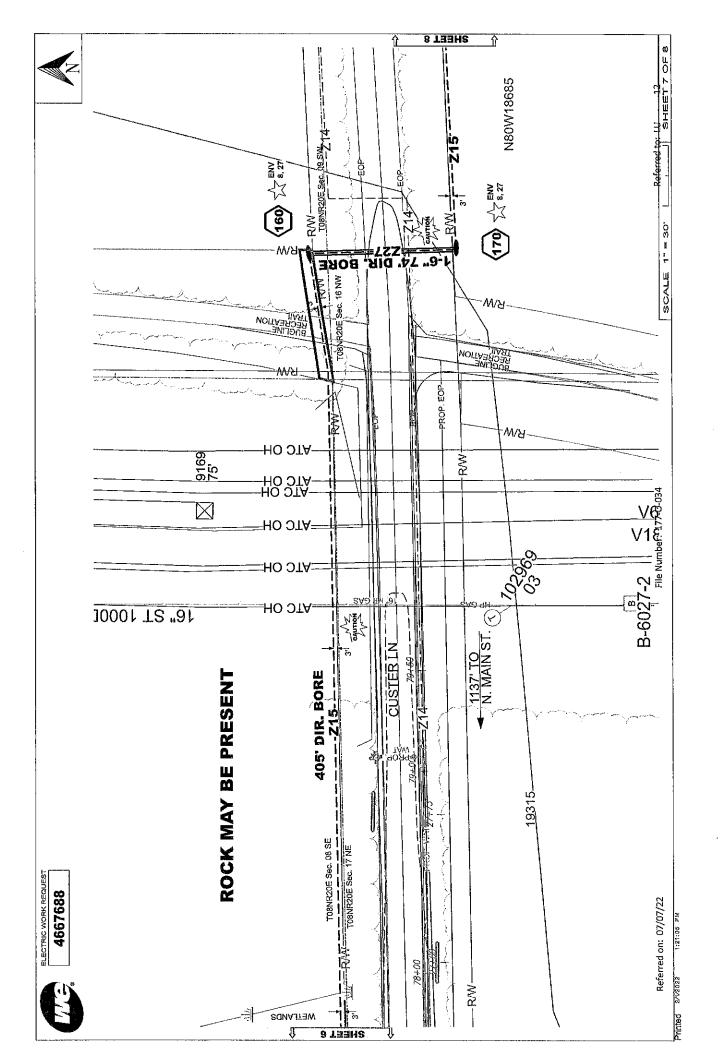












LU 13 SHEET 8 OF 8 T08NR20E Sec. 09 SW — R/W ——— 317.7 SS 1Z 94U4185 25C 911917 190 45-3 INSTALLED ON WR 4667687 **☆ 2EE MB 4667687** ♦ WETLANDS SCALE 1" = 30" N80W18651 Z7 N2 160 180 50-7 STD 110-14.5 STD 110-41.6 *INSTALL SWITCH ARM PARALLEL TO CONDUCTORS DISC #71266 3-INDFAOH FCI'S EAST FI #802009 8"DSCR-30'L 7/16"P-5/16"S BOX CULYERT -GUARD RAIL T08NRZ0E Sec. 16.NW WETLANDS File Number: 177-0-034 N80W18685 PROTECTION TECH: JERRY DEY, 414-587-3064 HOH 습 1585' TO N. MAIN ST. WETLANDS 395' DIR. BORE 215 874' **ROCK MAY BE PRESENT CUSTER LN** WETLANDS -trate Manufactured
-installation Date
-tal Serial #
-tal Serial #
-tal Cartion is Adulusted. Call Planning Eng.
HOLLY HIGGINS, 262-574-3118
-- CALLEDCO WHEN INSTALLATION COMPLETE ELECTRIC WORK REQUEST 4667688 WETLANDS Referred on: 07/07/22 FCI ATTRIBUTE
PLANNING
Feeder
Mount#
Direction
Plee H
Phase
Type (OH/UG)
PROTECTION
Size
Const. Units INSTALLATION

•Manufacturer --RW--RW-Printed 24/2022 SHEET 7

WE ENERGIES - ELECTRIC OPERATIONS	OVERHEAD PRIMARY	STANDARD WIRE KEY	MIRE KEY	NEUTRAL N 4 #0 ACCD	SECONDARY - 1PHASE S 6DX	SECONDARY - 3PHASE \$ 1/0 TXF
CLEARANCE NOTES:	E. F. H. Q. R. W. X or Z			N 1#1/0 ACSR	S1 4 72	\$1 4/0 TXF
1.0CATION OF OBSTRUCTIONS ARE FROM RECORDS AND MUST BE VENIFIED IN THE FIELD. Z 1 #2 ACSR	Z 1#2ACSR	DIRECT BIRY PRIMARY = E E H O B W X 2 2 7	7.0 X W & O H H H	N2 1-#3/0 ACSR	53 1/0 TXR	\$3 3/0 TX
-MAINTAIN 2" MIN, CLEARANCE BETWEEN OUTSIDE FACE OF MANHOLE & BELL OF PIPE.	Z1 1#1/0 ACSR			N3 1-#4/0 AL	S4 3/0 TXR	\$4 350 TX
THIS ADDITION OF AND WATER MAINS	Z2 1#3/0 ACSR	Z13 1#1 AL 25KV	X22 1 #2 Cu 15KV	N4 1-#336 ACSR	S5 350 TXR	\$5 750 TX
	Z3 3 #2 ACSR	Z14 3#1 AL 25KV	X23 3 #2 Cu 15kV	N5 REMOVAL	S6 750 TXR	\$6 1/0 QXF
-MAINTAIN 2' MIN. VERTICAL CLEARANCE AT CROSSINGS OF SEWER OR WATER MAINS.	Z4 3#1/0 ACSR	Z15 3 #500 AL 28KV	Z24 1 #2 Cu 25KV	S INING	S7 1/01XF	\$7 3/0 QXF
-MAINTAIN 5" MIN. HORIZONTAL DIST. BETWEEN CONDUIT AND SEWER.	Z5 3#3/0 ACSR	X16 1 #2 AL 15KV	Z25 3 #2 Cu 25KV	C 1/4" ABM GIV	S8 4/0 TXF	\$8 350 QXR
-MAINTAIN 3' MIN HORIZONTA! DIST BETWEEN CONFIRT AND WATER MAINS	Z7 3#336 ACSR	X17 3 #2 AL 15KV			S9 336 TXR	\$9 750 QXR
MOTE AT EXAMPLES CHOWS: A DE MANIMUM METANCES DECEMBER OF THE FOR	Z9 SPECIAL LIST ON SKETCH	X18 3 #500 AL 15KV			S10 750 TXF	\$10 3 WIRE REMOVAL
	Z10 1 WIRE REMOVAL	R19 3#1/0 AL 35KV		62 5/6 ANIM GOT	S11 3 WIRE REMOVAL	\$11 3/0 QXR
SPECIFIC CLEARANCE REQUIREMENTS. ADDITIONAL UNDERGROUND INFORMATION ON	Z11 2 WIRE REMOVAL	R20 3 #750 AL 35KV	Z29 SPECIAL-LIST	G4 3/8" POLE GUY	S12.3 WIRE MAIN S14.6DX CIC	\$12.4 WIRE REMOVAL
EXCAVATION, BACKFILLING AND CLEARANCES CAN BE FOUND IN STD. 281-02.	Z12 3WIRE REMOVAL	Z21 3 #750 AL 28KV	ON SKETCH	G5 7/16" POLE GUY	S15 1/0TX CIC	

WE ENER
EROSION CONTROL LEGEND


 APPROXIMATE LOCATION FOR UNDERGROUND FACILITY EXCAVATIONS
8,27

AFFROXIMATE LUCATION FOR UNDERGROUND FACILITY EXCAVATI	INLET PROTECTION, TYPE
8 27	A/B/C/D

CB/C/D	CO S STANDER CONTROL HOW HAT THE TAXABLE STANDERS
9	or 9.5"/20" EROSION EEL









^^^^^^^^

SOIL STABILIZER, TYPE B

EROSION MAT CLASS I, TYPE A

#######

EROSION MAT CLASS I, TYPE B

EROSION MAT CLASS I, TYPE A URBAN EROSION MAT CLASS I, TYPE B URBAN * * * * * *

EROSION MAT CLASS II

×× ×× ×× ×

EROSION MAT CLASS III

\$8888

VEGETATIVE BUFFER

TRACKING PAD TIMBER MAT APPROXIMATE DEWATERING BASIN LOCATION eferredamaciOW/4074/2id.ow DM

SILT FENCE

GIES WORK REQUEST ENVIRONMENTAL NOTES (Notes 1 through 7 apply to ALL work requests)

13. All excess spoils shall be removed from wetlands and placed in a suitable upland location.
14. Trenching and pit excavations within wetlands shall include soil segregation to facilitate

elevations. 15. Poles scheduled to be removed, and that occur within wettand, shall be cut at the ground

restoration of pre-construction soil stratification, and restoration to pre-construction

16. No work can be performed within the banks or below the ordinary high watermark of any

Waterways surface.

navigable waterways/streams.

7. No crossing of navigable waterways with equipment can occur. Foot traffic is allowed.

18. Any disturbed soil within 75-feet of the ordinary high water mark of any navigable waterways/streams shall be stabilized within 24 hours of construction completion.

Threatened or endangered species are known to occur in the work area. It is illegal to harass, harm, or kill a protected species under state and federal regulations. Proper precautions shall be taken to ensure harm to individuals is avoided.

Threatened and Endangered Species

6

20. In order to protect the threatened or endangered species, work must be conducted between November 5 and March 15.
21. Exclusion 'fencing must be installed at the work area prior to March 15.
22. A qualified biologist must be present when conducting work at this location.

Z

If WDNR and/or USACE permits were obtained for the project, all permit conditions shall be met during construction of the project.

Erosion Control

- If soil disturbance occurs on slopes or channels/ditches leading to wetlands or waterways, or within wetlands, the disturbed areas shall be stabilized and appropriate erosion control. Best Management Practices (BMP's) shall be implemented.
- Erosion Control BMR's shall meet or exceed the approved WDNR Storm Watter Management Teachrical Standards (http://drv.m.gov/ropio/stormwater/standardsconst, standards...html).
 Refer to We Energies Construction Site Sediment and Erosion Control Standards.
 Inspect installed erosion control BMP's at least one time per week and after ½" rain events:

repair as necessary.

5. When temporary stablization is required (e.g. for winter or short-term construction) prior to final restoration, soil stabilizar shall be installed wherever possible. Erosion mat shall be used temporarily only where appropriate, in accordance with state standards, and when approved by the Operations Supervisor.

Contaminated Soils

6. Whenever soil exhibiting obvious signs of contamination (e.g., discoloration, petroleum or solvent code, free flightids other than water, burled containers or banks, or other obvious signs of environmental impacts) is encountered during excavation or installation, cease work immediately, take appropriate immediate precautions to ensure worker health and safety, and contact the Operations Supervisor or Inspector

If an oil spill occurs during construction, call the Environmental Incident Response Team (EIRT) at 414-430-3478:

State regulated invasive species are known to occur in the work area. Reasonable precautions are legally required to prevent the spread of these species. The Wisconsin Council on Forestry Transportation and Utility Rights-of Way Best Management Practices

Invasive Species

ន

should be followed: (http://council.wisconsinforestry.org/invasives/transportation/).

Cultural and Historical Resources, cont.

2 ģ

The project is within or adjacent to an area that is identified by the State of Wisconsin as potentially having Native American artifacts, burial mounds or burial sites, which could be encountered during construction.

If human bone or any artifacts are discovered during construction, work must cease immediately. Contact the Environmental Department who will contact the State Burial Sites Preservation Office and determine the next steps that must be taken in order to comply with state law. Work at that site MAY NOT PROCEED until the Environmental A "qualified archaeologist," as specified under Wis. Stats 157.70 (1) (ii) and Wis. Admin. Code HS 2.04 (6), must be present to monitor all ground disturbing activities.

Frac-out Contingency Plan

Department authorizes it.

8

- a. Any quantity of oil is spilled into surface water;
 b. Any oil spill greater than 50 ppm PCB into a sewer, vegetable garden, or grazing land;
 c. Any oil spill containing greater than 500 ppm PCB;
 d. Five gallons or more of oil spilled to the ground;
 e. Any oil spill involving a police department, fire department, DNR, or concerned property owner.

Notes 8 through 27 apply as noted at specific points within each work request:

Dewatering

Dewatering of pits or trenches shall be done in accordance with state standards. Use an approved sediment bag, a straw bale dewatering basin, a combination of both, or equivalent.

Wetlands

- 9. As much as practicable, the majorityof the work shall be staged from the public roadways and road shoulders, keeping equipment out of adjacent wetlands.
 10. All work shall be conducted to minimize soil disturance. No rutting will be allowed within the wetlands.
- 11. If soils are not frozen or stable to a point that avoids rutting, timber mats, mud tracks, or
 - equivalent shall be utilized to access pole locations. Excavated soils cannot be stockpiled in wetlands.

File Number: 177-0-034

27. A frac-out contingency plan shall be on-site and implemented accordingly. The contingency plan shall incorporate the following components. a. Continuously inspect the bore paths for frac-outs in order to respond quickly.

and appropriately. b. Containment materials (e.g. silt fence, straw bales, sand bags, etc.) shall be on site and available should a frac-out occur. c. A vac truck shall be accessible on short notice in order to respond

Appendix A

AYE 24 NAY 0 ABSTAIN ABSENT 1

✓ Passed By Majority Vote

AYE

AYE

Ordinance 177-0-034

Ordinance 177-O-034: Approve Easement To Wisconsi...

D14 - Mommaerts	D15 - Kolb	D16 - Crowley	D17 - Meier	D18 - Nelson	D19 - Enriquez	D20 - Schellinger	D21 - Gaughan	D22 - Wysocki	D23 - Hammitt	D24 - Bangs	D25 - Johnson	
AYE	AYE	AYE	AYE	ABSENT	AYE	AYE	AYE	AYE	AYE	AYE	AYE	AYE
D1 - Foti	D2 - Weil	D3 - Morris	D4 - Batzko	OS-Gant	D6 - Walz	D7 - LaFontain	D8 - Michalski	D9 - Heinrich	D10 - Thieme	D11 - Howard	D12 - Wolff	D13 - Decker

AYE

AYE

AYE

AYE

AYE

July 26 2022 - July 26 2022 07:14:58 PM

