### ENROLLED ORDINANCE 176-78

### FIRST REVISION TO LAYING OUT, RELOCATION AND IMPROVEMENT OF COUNTY TRUNK HIGHWAY O, I-94-TO BLUEMOUND ROAD (USH 18), PROJECT I.D. 2722-07-71

WHEREAS, the County Board of Supervisors of Waukesha County finds that the proper improvement in maintenance of County Trunk Highway O in the City of Brookfield from a point that is 746.09 feet North of and 8.65 feet East of the Southwest comer of the Northwest 1/4 Section 35, Town 7 North, Range 20 East, in the City of Brookfield, Waukesha County, State of Wisconsin to a point that is 1081.38 feet South of and 15.69 feet West of the Northwest comer of the Southwest¼ comer of Section 26, Town 7 North, Range 20 East, in the City of Brookfield, Waukesha County, State of Wisconsin, requires certain relocation or changes and the acquisition of certain rights of way as shown on the plat marked "Plat of Right of Way Required for CTH 0 1-94 TO BLUEMOUND ROAD (USH 18), Project ID 2722-07-71".

THE COUNTY BOARD OF SUPERVISORS OF THE COUNTY OF WAUKESHA DOES ORDAIN that the plat marked "Plat of Right of Way Required for CTH O I-94 TO BLUEMOUND ROAD (USH 18), Project ID 2722-07-71" on file in the County Clerk's office is adopted by reference under the authority granted by Section 83.08 and Chapter 32 of the Wisconsin Statutes.

IT IS FURTHER ORDAINED that County Trunk Highway O in the City of Brookfield is hereby changed or relocated from a point that is 746.09 feet North of and 8.65 feet East of the Southwest comer of the Northwest 1/4 Section 35, Town 7 North, Range 20 East, in the City of Brookfield, Waukesha County, State of Wisconsin to a point that is 1081.38 feet South of and 15.69 feet West of the Northwest comer of the Southwest¼ corner of Section 26, Town 7 North, Range 20 East, in the City of Brookfield , Waukesha County, State of Brookfield , Waukesha County, State of Wisconsin in accordance with the plat marked "Plat of Right of Way Required for CTR O 1-94 TO BLUEMOUND ROAD (USH 18), Project ID 2722 07-71".

IT IS FURTHER ORDAINED that the County shall acquire those rights of way and other interests as shown on the plat marked "Plat of Right of Way Required for CTR O I-94 TO BLUEMOUND ROAD (USH 18), Project ID 2722-07-71".

### FIRST REVISION TO LAYING OUT, RELOCATION AND IMPROVEMENT OF COUNTY TRUNK HIGHWAY O, I-94-TO BLUEMOUND ROAD (USH 18), PROJECT I.D. 2722-07-71

Presented by: Public Works Committee

David W. Swan, Chair

James Batzko

Absent

Keith Hammitt

Absent

Christine M. Howard

Darlene M. Johnson

Chris Mommaerts

linger Thomas J. Schellinger

The foregoing legislation adopted by the County Board of Supervisors of Waukesha County, Wisconsin, was presented to the County Executive on:

Date: Margaret Martman, County Clerk

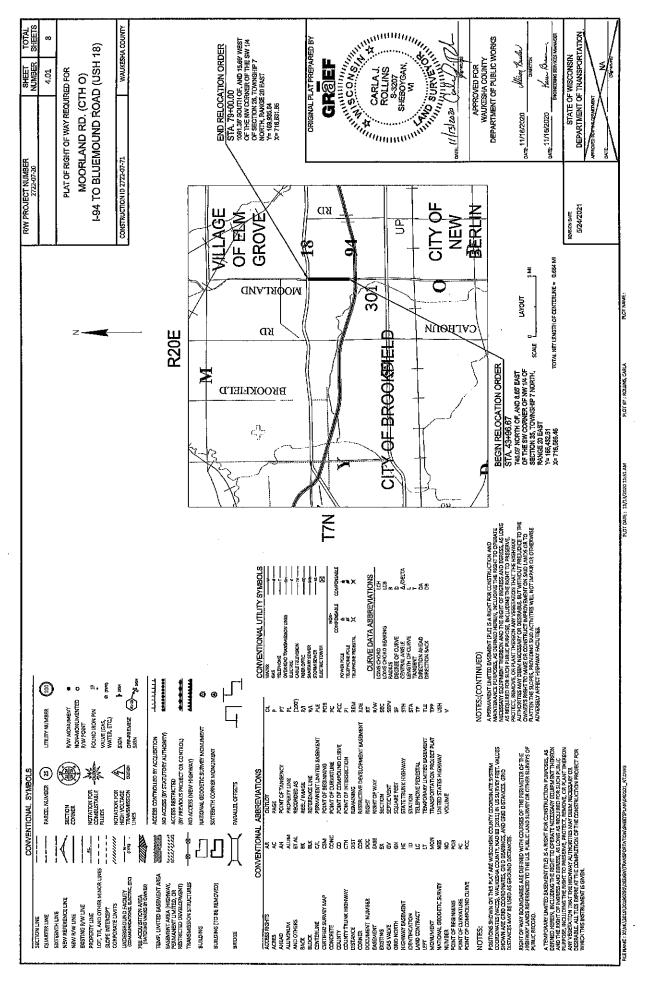
The foregoing legislation adopted by the County Board of Supervisors of Waukesha County, Wisconsin, is hereby:

Approved: \_\_\_\_X Vetoed:

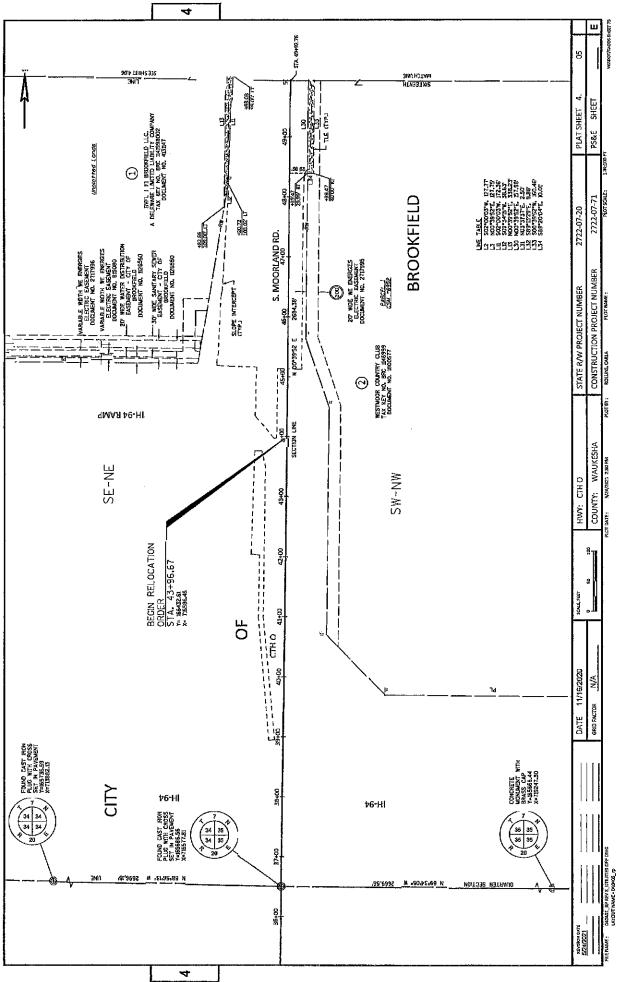
30/2021 Date:

Paul Farrow, County Executive

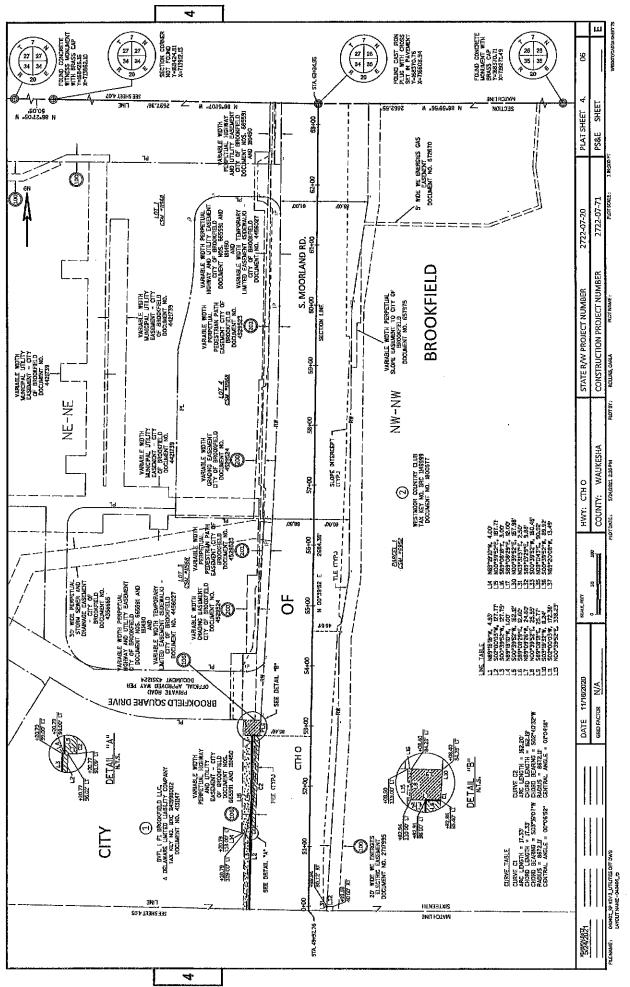
176-0-082

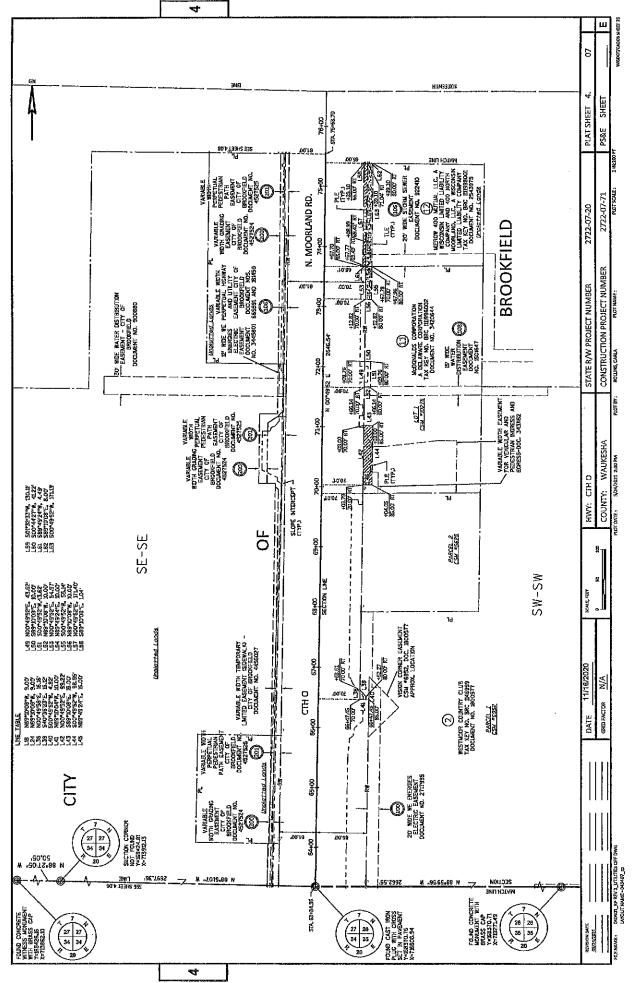


						<b>_</b>	r	4								J	1				ш
	TOTAL ACRES	REM.	11.276	148,675	2.186	1.706	1.587	0.703	1361											4.02	
12	IRED	TOTAL	0.040		:		1	;												PLAT SHEET 4	PS&E SHEET
er available sourc r which are not	R'W ACRES REQUIRED	EXISTING	0.000				:											-		20	17-70-2272
OLLS OR OTHE OF THE OWNER BE ACOURED.	à	NEW	0,040	;	;	1	# # 7	:	-											2722-07-20	2772
AND ARE DERIVED FRANTIZE ROLLS OF OTHER AVAILABLE SOURCES AND MAY NOT INCLIDE LANDS OF THE OWNER WHICH ARE NOT CONTIGUOUS TO THE AREA TO BE ACOURTD.	EASEMENT ACRES REQUIRED	P.L.E.	0.015	1	0.055	0.034	0.020	0.007												STATE R/W PROJECT NUMBER	CONSTRUCTION PROJECT NUMBER
OMPUTED	EASEMEN	T.LE.	121.0	0,039	0.054	0.023	0.039	610.0	0,027											-	CONST
F LAND INTERESTS * DENOTES AREAS COMPUTED	TOTAL AREA	ACRES	11.316	148,675	2.186	1.706	1587	0.703	1181											HWY: MOORLAND ROAD (CTH O)	WAUKESHA
PURPOSED ONLY AND ARE STRUCT TO CHANCE PROR TO THE TRANSFER OF LAND INTERESTS TO WALKESHA COUNTY. * DENOTES AREAS		INTEREST REQ'D.	ਸ਼ਿੰਦ ਸ਼ਿੰਦ	TLE	эц, ріе, те	PLE, TLE	PLE, TLE	PLE, TLE	TLE	INTEREST	CONVEYANCE OF RIGHTS	CONVEYANCE OF RIGHTS	CONVEYANCE OF RIGHTS	CONVEYANCE OF RIGHTS	CONVEYANCE OF RIGHTS	CONVEYANCE OF RIGHTS	CONVEYANCE OF RIGHTS	CONVEYANCE OF RIGHTS			
PURPC					UABIUTY COMPANY		ANY AND 400 NORTH	APANY, AS TO AN SCONSIN LIMITED												Scale, FEET	
sts required		OWNERS	BVFL I FI BROOKFIELD LLC, A DELAWARE UMITED LIABILITY COMPANY		WEST BILJEMOUND ROAD PROPERTIES LLC, A WISCONSIN LIMITED LABILITY	MEDONALDS CORPORATION, A DELAWARE CORPORATION	MIEROW 400 MUTUAL LIC, A WISCONSIN LIMITED LIABILITY COMPANY AND 400 NORTH MOORLAND 14C, A WISCONSIN LIMITED LIABILITY COMPANY	410 NORTH MOORLAND, LLC, A WISCONSIN LIMITED LUABILITY COMPANY, AS TO AN UNDVIDED 1,72 INITEREST AND ANTEROW 410 FIRESTONE LLC, A WISCONSIN LIMITED LIABILITY COMPANY, AS TO AN UNDIMDED 1,72 INTEREST	BRUENIG INVESTMENTS, LLC, A WISCONSIN LIMITED LLABIUTY COMPANY				ER	W	ł	DF TRANSPORTATION	DING EASEMENT	CITY OF BROOKFIELD - PERPETUAL PEDESTRIAN PATH EASEMENT		DATE 11/16/2020	ISRID FACTOR N/A
schedule of Lands & Interests required			BVFLIFI BROOKFIELD LLC. /		WEST BLUEMOUND ROAD P	McDONALDS CORPORATION	MIEROW 400 MUTUAL LLC, MOORLAND LLC, A WISCON	410 NORTH MOORLAND, LL UNDIVIDED 1/2 INTEREST A LLABIUTY COMPANY, AS TO	BRUENIG INVESTMENTS, LLC	OWNER	WE ENERGIES - ELECTRIC	AT&T WISCONSIN	CITY OF BROOKFIELD - WATER	CLTY OF BROCKFIELD - STORM		WISCONSIN DEPARTMENT OF TRANSPORTATION	CITY OF BROOKFIELD - GRADING EASEMENT	CITY OF BROOKFIELD - PERF			
DULE OF		SHEET NO.	4.05,4.06	4.05, 4.06, 4.07	4.07, 4.08	4.07	4.07	4.07,4.08	4.08	SHEET	4.05, 4.06	4.08	4.07, 4.08	4.07	4.06,4.07,4.08	4.08	4.05,4.07	4.05,4.07			
SCH		PARCEL NO.	1	2	6	ដ	ដ	, Et	14 <sup>1</sup>	UTURY NO.	100	<u>107</u>	103	105	106	107	200	201		REVISION DATE	05/24/2021

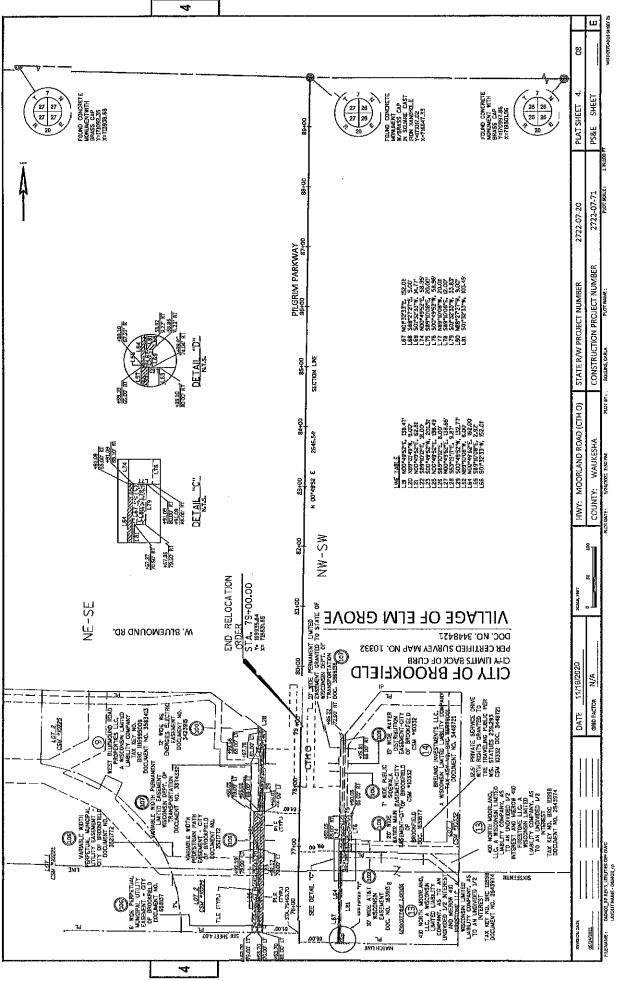


File Number: 176-0-082





File Number: 176-0-082



File Number: 176-0-082

### FISCAL NOTE

### FIRST REVISION TO LAYING OUT, RELOCATION AND IMPROVEMENT OF COUNTY TRUNK HIGHWAY 0, I-94-TO BLUEMOUND ROAD (USH 18), PROJECT I.D. 2722-07-7

This ordinance approves the acquisition of right of way for Capital Project #201502, CTH O (Moorland Road) from Interstate 94 to US Highway 18 (Bluemound Road). Department management is requesting approval of additional expenditure authority in a separate ordinance to fund acquisition costs, ("Modify the 2022-2026 Capital Plan and 2021 Capital Project budget to increase land acquisition expenditures for Capital Project #201502 CTH O, I-94 to USH 18").

Willion Purhity

William Duckwitz Budget Manager -11/2/2021

Referred on: 11/04/21	File Number: 176-0-082	Referred to: PW
		Keleffed to: PW

### **VOTING RESULTS**

## AYE 22 NAY 0 ABSTAIN ABSENT 3

Passed By Majority Vote

# Ordinance 176-0-082

Ordinance 176-O-082: First Revision to Laying Out, Rel			
D1 - Foti	AYE	D14 - Mommaerts	AYE
D2 - Zimmermann	AYE	D15 - Mitchell	ABSENT
D3 - Morris	AYE	D16 - Crowley	AYE
D4 - Batzko	AYE	D17 - Paulson	AYE
D5 - Dondlinger	AYE	D18 - Nelson	AYE
D6 - Walz	AYE	D19 - Vacant	ABSENT
D7 - LaFontain	AYE	D20 - Schellinger	AYE
D8 - Michalski	AYE	D21 - Gaughan	AVE
D9 - Heinrich	AYE	D22 - Wysocki	AYE
D10 - Swan	AYE	D23 - Hammitt	AYE
D11 - Howard	AYE	D24 - Whittow	ABSENT
D12 - Wolff	AYE	D25 - Johnson	AYE
D13 - Decker	AYE		

November 23 2021 - November 23 2021 07:16:31 PM

