ENROLLED ORDINANCE 175-57

LAYING OUT, RELOCATION AND IMPROVEMENT OF COUNTY TRUNK HIGHWAY O, I-94-TO BLUEMOUND ROAD (USH 18), PROJECT I.D. 2722-07-71

WHEREAS, the County Board of Supervisors of Waukesha County finds that the proper improvement in maintenance of County Trunk Highway O in the City of Brookfield from a point that is 746.09 feet North of and 8.65 feet East of the Southwest corner of the Northwest 1/4 Section 35, Town 7 North, Range 20 East, in the City of Brookfield, Waukesha County, State of Wisconsin to a point that is 1081.38 feet South of and 15.69 feet West of the Northwest corner of the Southwest ½ corner of Section 26, Town 7 North, Range 20 East, in the City of Brookfield, Waukesha County, State of Wisconsin, requires certain relocation or changes and the acquisition of certain rights of way as shown on the plat marked "Plat of Right of Way Required for CTH O I-94 TO BLUEMOUND ROAD (USH 18), Project ID 2722-07-71".

THE COUNTY BOARD OF SUPERVISORS OF THE COUNTY OF WAUKESHA DOES ORDAIN that the plat marked "Plat of Right of Way Required for CTH O I-94 TO BLUEMOUND ROAD (USH 18), Project ID 2722-07-71" on file in the County Clerk's office is adopted by reference under the authority granted by Section 83.08 and Chapter 32 of the Wisconsin Statutes.

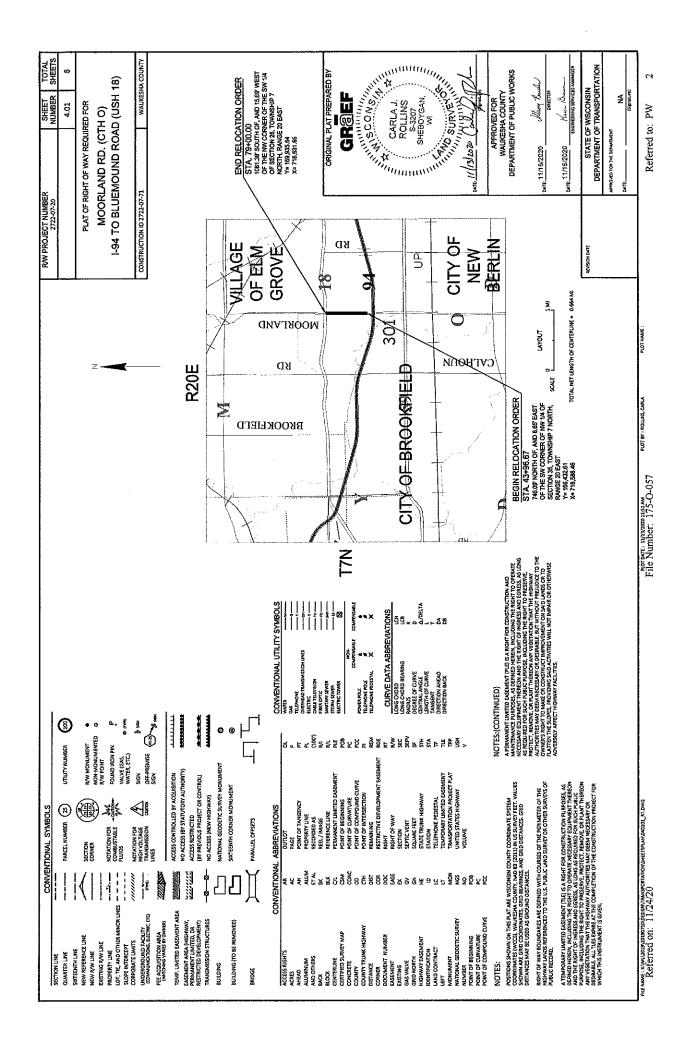
IT IS FURTHER ORDAINED that County Trunk Highway O in the City of Brookfield is hereby changed or relocated from a point that is 746.09 feet North of and 8.65 feet East of the Southwest corner of the Northwest 1/4 Section 35, Town 7 North, Range 20 East, in the City of Brookfield, Waukesha County, State of Wisconsin to a point that is 1081.38 feet South of and 15.69 feet West of the Northwest corner of the Southwest 1/4 corner of Section 26, Town 7 North, Range 20 East, in the City of Brookfield, Waukesha County, State of Wisconsin in accordance with the plat marked "Plat of Right of Way Required for CTH O I-94 TO BLUEMOUND ROAD (USH 18), Project ID 2722-07-71".

IT IS FURTHER ORDAINED that the County shall acquire those rights of way and other interests as shown on the plat marked "Plat of Right of Way Required for CTH O I-94 TO BLUEMOUND ROAD (USH 18), Project ID 2722-07-71".

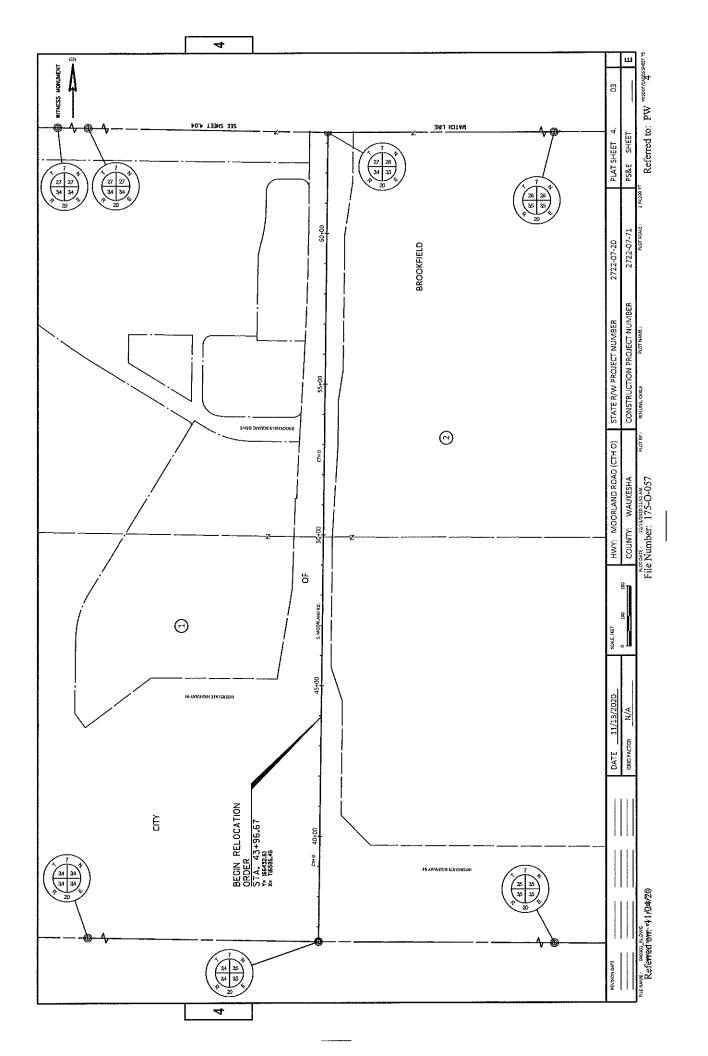
File Number: 175-O-057

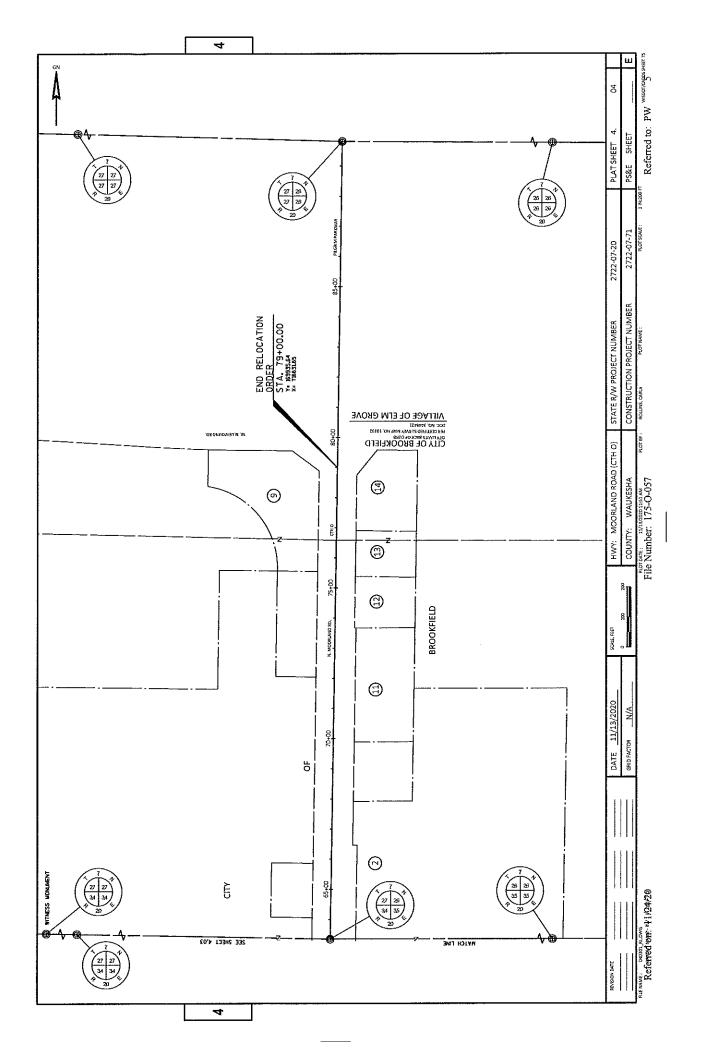
LAYING OUT, RELOCATION AND IMPROVEMENT OF COUNTY TRUNK HIGHWAY O, I-94-TO BLUEMOUND ROAD (USH 18), PROJECT I.D. 2722-07-71

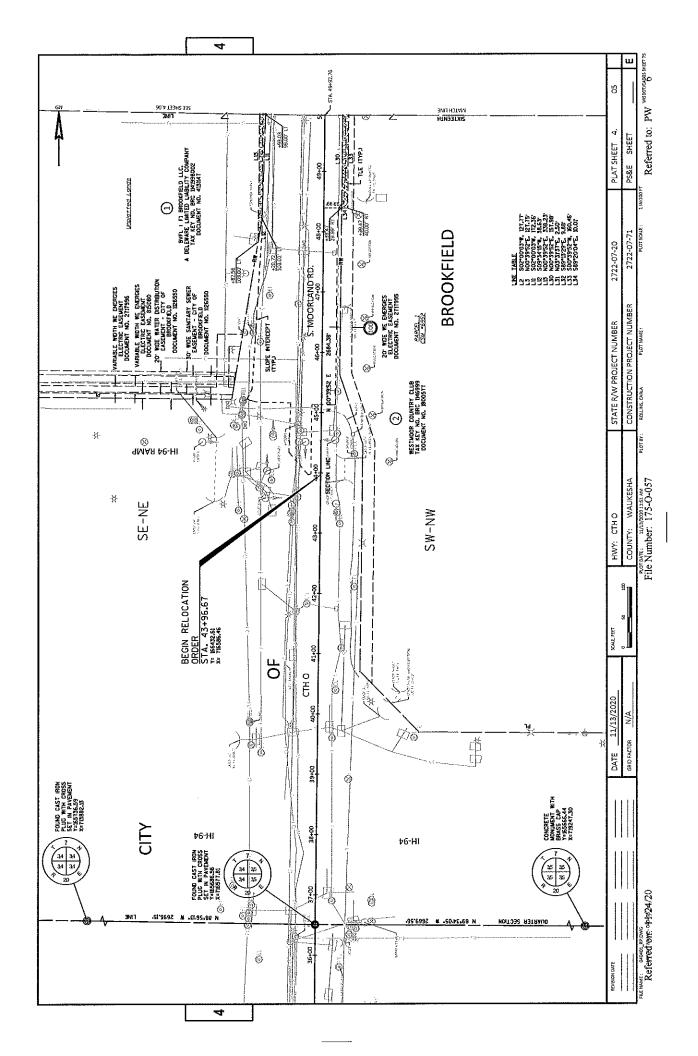
Presented by: Public Works Committee
David W. Swan, Chair
James Batzko
Keith Hammitt
Christine M. Howard
Darlene M. Johnson
Chris Mommaerts
Thomas J. Schellinger
The foregoing legislation adopted by the County Board of Supervisors of Waukesha County, Wisconsin, was presented to the County Executive on:
Date: 12/19/2020, Margaret Wartman, County Clerk
The foregoing legislation adopted by the County Board of Supervisors of Waukesha County, Wisconsin, is hereby: Approved:X Vetoed:
Date: 12/18/2020 , Saul Farrow, County Executive

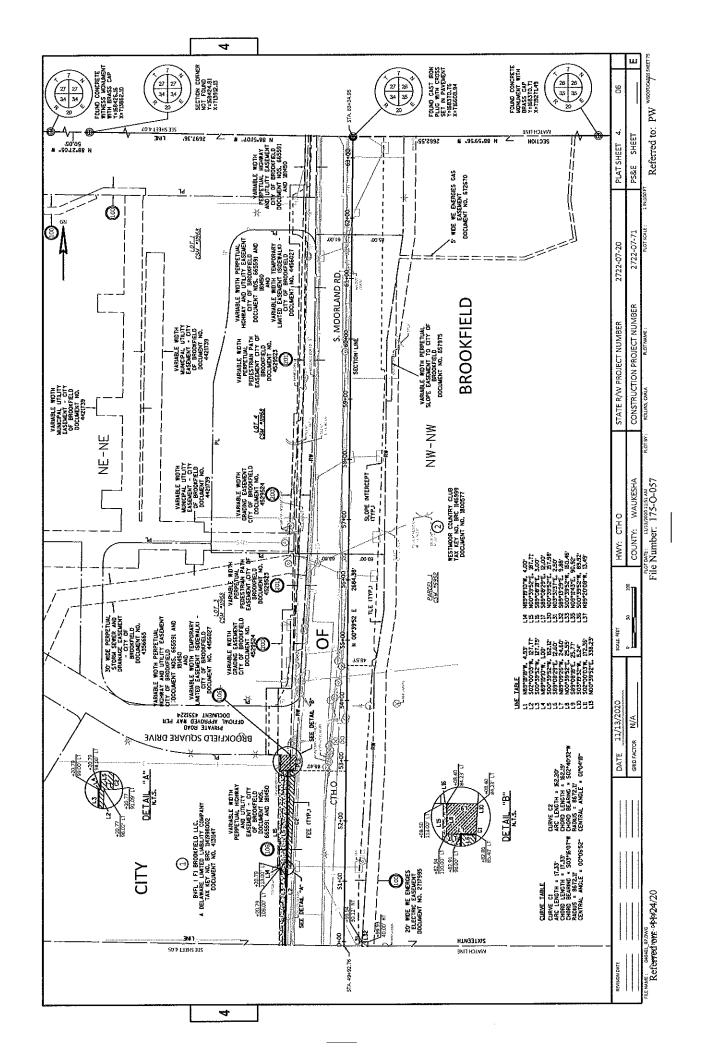


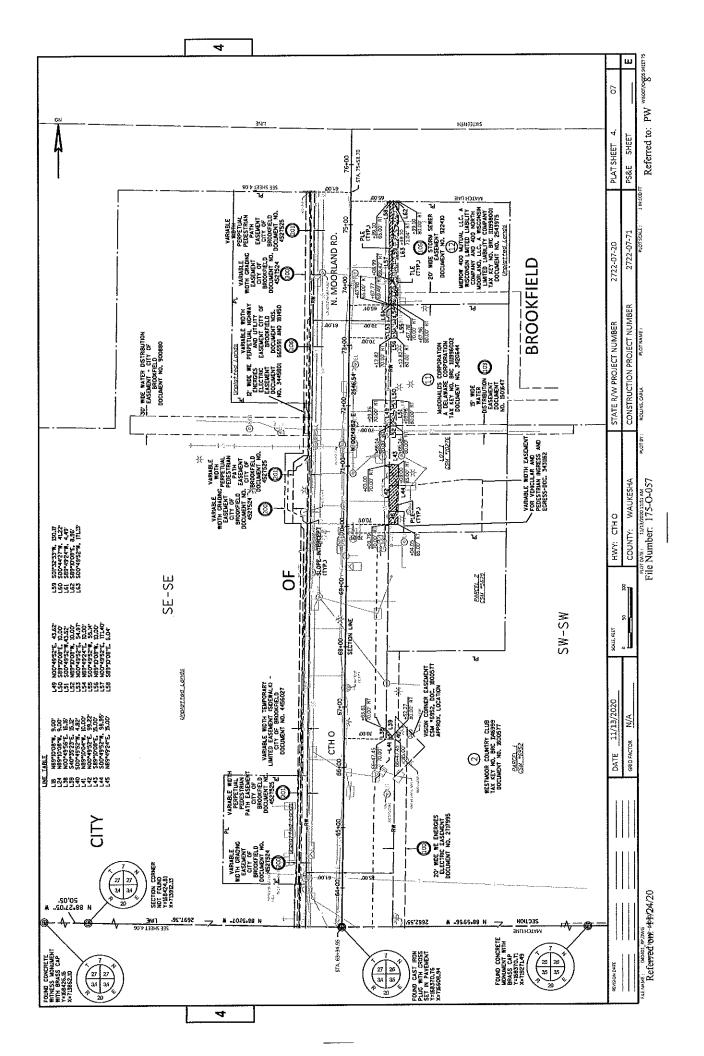
								4									
	TOTAL ACRES	REM.	11.276	148.675	2.186	1.706	1.587	0.703	1,181		***************************************		***************************************				
SES	IRED	TOTAL	0.040		;	4			:				**************************************	***************************************			
R AVAILABLE SOUR I WHICH ARE NOT	R/W ACRES REQUIRED	EXISTING	0.000	-	:	:		3 %	:				***************************************				
ROLLS OR OTHE OF THE OWNER BE ACQUIRED.	, A	NEW.	0.040		:	;		•	::								
AND ARE DERWED FROM TAX ROLLS OR OTHER AVALLABLE SOURCES AND MAY NOT INCLUDE LANDS OF THE OWNER WHICH ARE NOT CONTIGUOUS TO THE AREA TO BE ACQUIRED.	CRES REQUIRED	P.L.E.	0.015		0.055	0.034	0.020	0.024	0.034								
	EASEMENT ACRES	T.L.E.	0.121	0.039	0.054	0.023	0.039	0.016	0.016								
SUBJECT TO CHANGE F. LAND INTERESTS * DENOTES AREAS COMPUTED	TOTAL AREA	ACRES	11.316	148.675	2,186	1,706	1.587	0.703	1.181	- Suppose							
UMPRAYS NAMES ARE FAUNDEN UP REFERENCE PURPOSED ONLY AND ARE SUBJECT TO CHANGE PURPOSE TO THE TRANSFER OF LAND INTERESTS TO WALKESHA COUNTY. * DENOTES AREAS.		INTEREST REG'D.	TLE, PLE, FEE	TLE	TUE, PUE	TLE, PLE	TE, PLE	TLE, PLE	TLE, PLE	CONVEYANCE OF RIGHTS	CONVEYANCE OF RIGHTS	CONVEYANCE OF RIGHTS	CONVEYANCE OF RIGHTS	CONVEYANCE OF RIGHTS	CONVEYANCE OF RIGHTS	CONVEYANCE OF RIGHTS	CONVEYANCE OF RIGHTS
SCHEDULE OF LANDS & INTERESTS REQUIRED		OWNERS	BVFLI FI BROOKFIELD LLC, A DELAWARE LIMITED LIABILITY COMPANY			MCDONALDS CORPORATION, A DELAWARE CORPORATION	MIEROW 400 MUTUAL LC, A WISCONSIN UMITED LIABILITY COMPANY AND 400 NORTH MOGRLAND LLC, A WISCONSIN LIMITED LIABILITY COMPANY	410 HORTH MOORIAND, LIC, A WISCONSIN LIMITED LIABILITY COMPANY, AS TO AN UNDIVIDED 1/2 INTEREST AND MIEROW 410 FIRESTONE LLC, A WISCONSIN LIMITED LIABILITY COMPANY, AS TO AN UNDIVIDED 1/2 INTEREST	BRUENIG INVESTMENTS, ILC, A WISCONSIN UMITED UABIUTY COMPANY		W CHENOLED - ELECTRIC	CITY OF BROOKEILD - WATER	CITY OF BROOKFIELD - STORM	CITY OF BROOKFIELD - OTHER	WISCONSIN DEPARTMENT OF TRANSPORTATION	CITY OF BROOKFIELD - GRADING EASEMENT	CITY OF BROOKFIELD - PERPETUAL PEDESTRIAN PATH EASEMENT
EDULE OF		. SHEET NO.	4.05, 4.06	4.05, 4.06, 4.07	4.07, 4.08	4.07	4.07	4.07, 4.08	4.08	200 100	4.03, 4.00	4.07. 4.08	4.07	4.06,4.07,4.08	4.08	4.06,4.07	4.06,4.07
SCH		PARCEL NO.	Ţ	2	ΰħ	Ħ	12	13	14	3	103	103	105	106	107	200	201

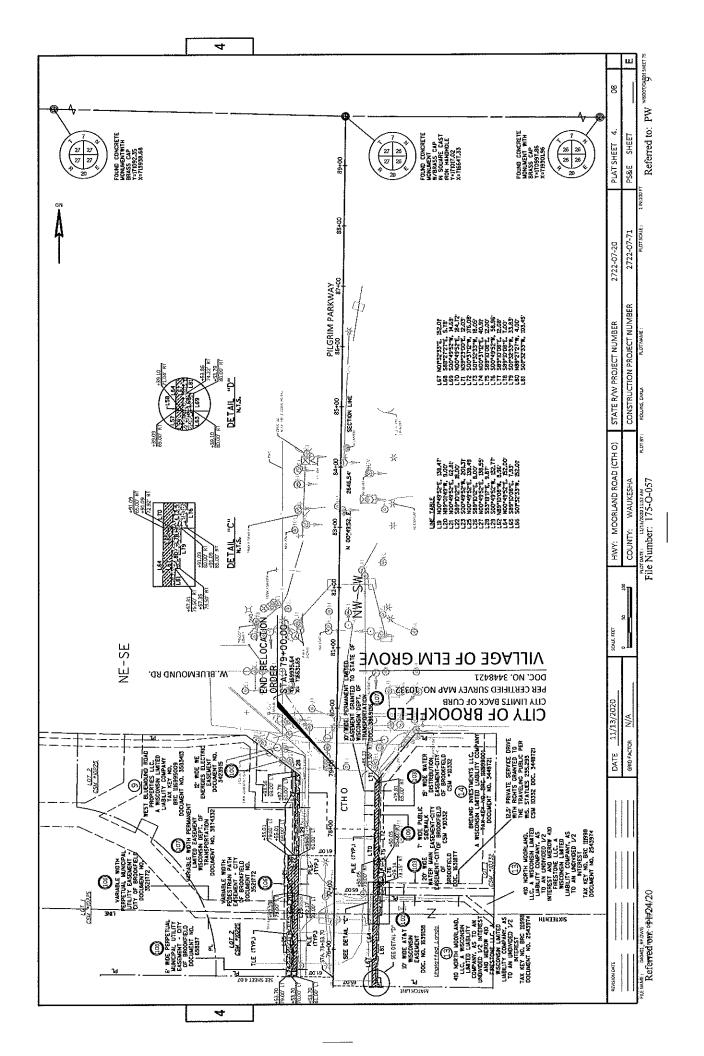












Ordinance 175-0-057

Ordinance 175-0-057. Laying Out Relocation And Improvement Of County Trunk Highway Q, I-94-To Bluemound Road (USH 18), Project LD, 2722-07-71

VOTE RESULTS: Passed By Majority Vote









0	
٠.,	
5	
回	
S	

D1 - Foti		AYE	D14 - N
D2 - Zimmermann		AYE	D15 - N
D3 - Morris		AYE	D16 - C
D4 - Batzko		AYE	D17 - P
D5 - Dondlinger		AYE	D18 - N
D6 - Walz		AYE	D19 - C
D7 - LaFontain		AYE	D20 - S
D8 - Michalski		AYE	D21 - G
D9 - Heinrich		AYE	D22 - V
D10 - Swan	Motion	AYE	D23 - F
D11 - Howard	Second	AYE	D24 - V
D12 - Wolff		AYE	D25 - J
D13 - Decker		AYE	

	AYE	AYE	AYE	AYE	AYE	AYE	AYE	AYE	AYE	AYE	AYE	AYE
And in contrast of the last of										And the second section of the second section of the second section second section second section second section second se		
Section and section in the section of the section o												
STATE OF THE PERSON NAMED IN COLUMN NAMED IN C	D14 - Mommaerts	chell	wley	son	nos	nmings	ellinger	ghan	ocki	nmitt	ttow	ารอท
ACCRETICATION SERVICES AND ADDRESS OF THE PROPERTY OF THE PROP	.4 - Mor	D15 - Mitchell	D16 - Crowley	D17 - Paulson	D18 - Nelson	D19 - Cummings	D20 - Schellinger	D21 - Gaughan	D22 - Wysocki	D23 - Hammitt	D24 - Whittow	D25 - Johnson
Control of the Contro	D1	D1	D1	D1	D	D1	D2	DZ	DZ	DŽ	DŽ	D